#### NOAA | National Ocean Service









# **Environmental Response Management Application (ERMA®)**

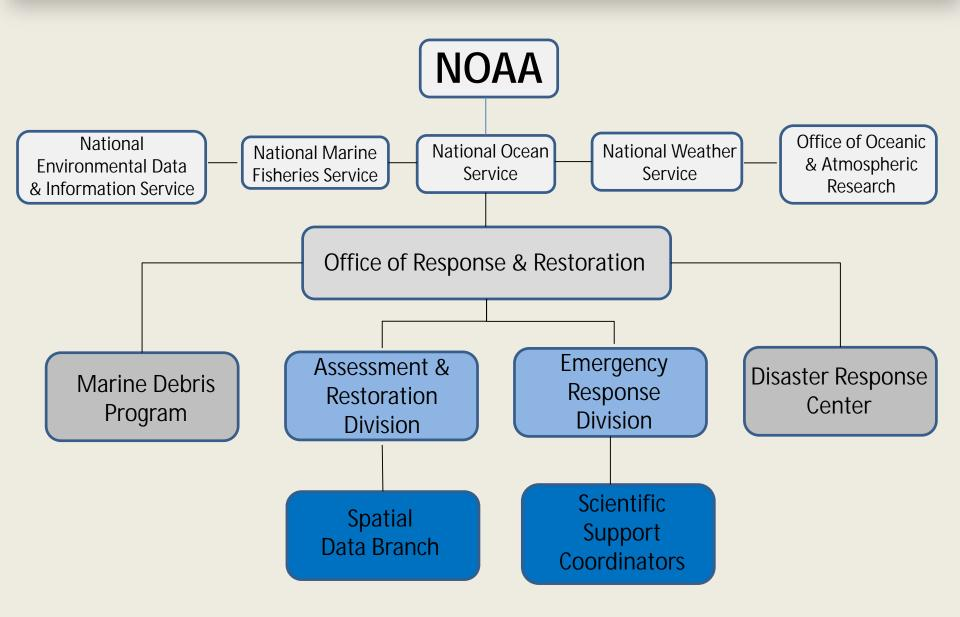
NOAA Office of Response & Restoration Regional Response Team 1 &2 April 13<sup>th</sup>, 2017

# **Overview**

- Quick OR&R/ERMA Overview
- Data in ERMA
  - Data Highlights
  - -GRPs
- Interoperability and Data Sharing
- ERMA Tools
- Questions (anytime!)

# **ERMA Background**

- erma.noaa.gov
- erma.noaa.gov/Atlantic
- erma.noaa.gov/Arctic
- erma.noaa.gov/GreatLakes
- erma.noaa.gov/caribbean



# Continuum of "Response" Framework for The Office of Response & Restoration



Response



**Assessment** 



Restoration

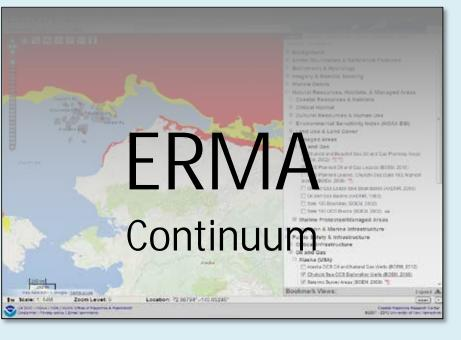


Outreach

Partnerships

Restoration

**Assessment** 



Planning

Training

Ongoing Incident
Support

Incident Notification

# What is ERMA?

- Customizable web based mapping application that provides centralized access and visualization of integrated data.
  - Creating and building upon relationships, partners, and data standards
  - Tiered system security that protects data.
    - Progressive disclosure
  - Scalability
  - Distributed contributions
  - Standardized user interface
  - Access via any <u>modern</u> web browser.

# **ERMA** as a Federal COP

- ERMA provides secure 24/7 access
- Planning support & tools
- Operational <u>AND</u> Environmental data
- Data Interoperability with RP and other agencies
- Maintains data after the Incident ends
- Internal and external audience
- Federal COP supports the Public right to know and government transparency

## ERMA is used to...

Visualize the situation status during an oil spill drill/training



Assess damage and plan for restoration



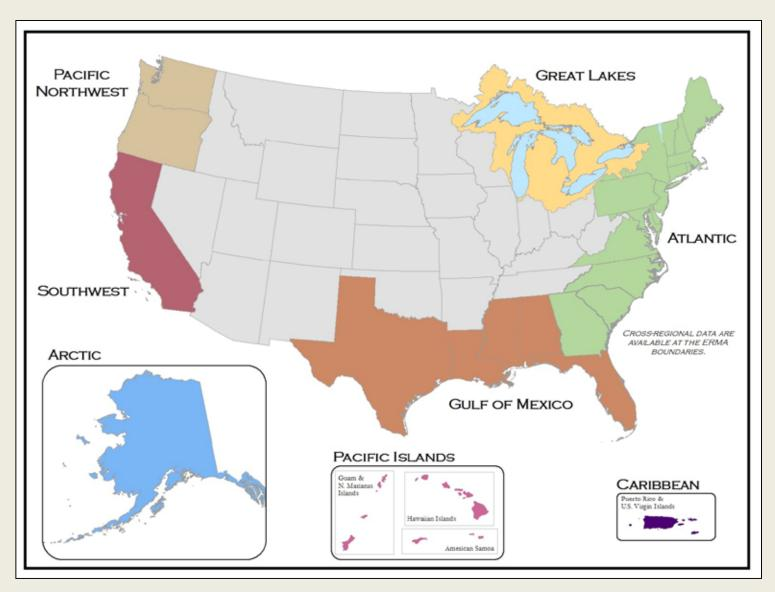
Create a Common Operational Picture in a disaster response



Analyze threats from climate change, drilling, and hurricanes



# Where is ERMA?



# **How is ERMA Data Updated?**

- GIS Data (shapefiles, real-time map services)
  - NOAA Spatial Data Branch Regional Data Managers
  - Trained Regional Partners
    - § State (California OSPR)
    - **§** Universities (University of Washington)
    - § U.S Coast Guard Academy
- Map Drawings
  - Trained Advanced Users
    - § USCG Sector Guam
    - **§** USCG District 9/Great Lakes



# **NOAA IM & ERMA Incident Support**

Requested through the NOAA SSC or RRC

- Small Case: Remote Support
- - Immediate Field Data QA/QC & Daylight Data Gaps
  - Ensures Highest Quality Data for Unified Command
  - Situational Awareness to Off-Site Leadership & Partners
  - Ensures Federal Retention of Response Data

# **ERMA Security**

# NOAA security assessment and guidelines

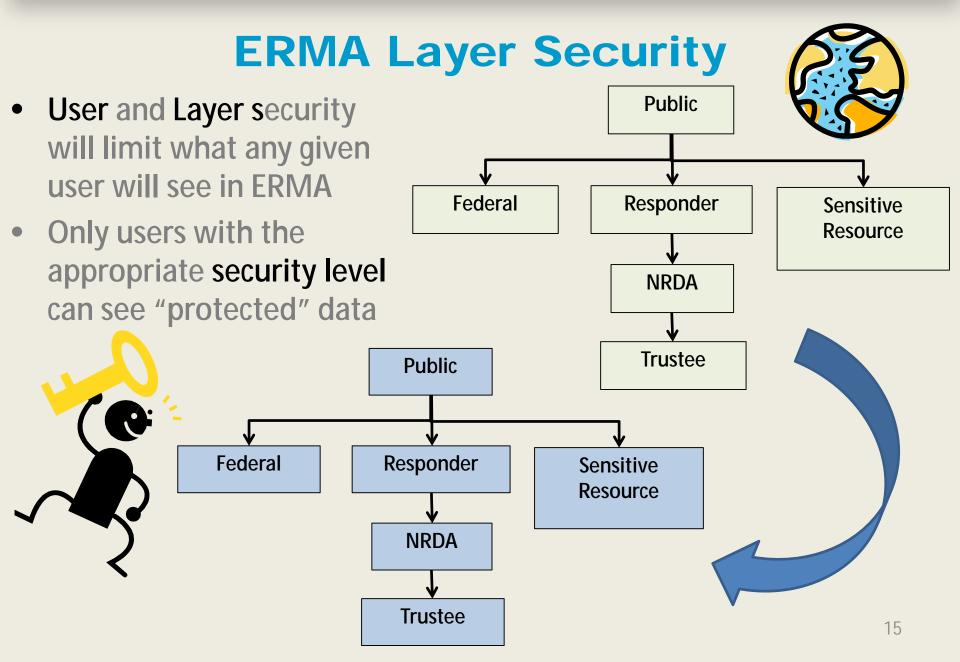
- Federal, secured Amazon Cloud environment
  - Full server redundancy
  - Cloud on 24/7
  - Ability to expand as needed
- Data sharing security
  - Account privileges
  - Event Specific
  - Restrict download
  - Token access for map services



## **ERMA Account Access**

- Public accounts
  - Publically available data (no login required)
- Restricted accounts for planning & response
  - Username/password required
    - Verified by NOAA
    - Various levels of access
      - Active incidents
      - Sensitive datasets
      - NRDA/Trustees
      - Drills
  - Password reset 90 days; Inactive accounts 6 months
- Data available only to appropriate users and use





#### NOAA

London

WEST VIRGINI

Charlot

Zoom L

Cleveland

Information Help Recent Data

Ann Arbor Toledo

> OHIO Columbus

**D**incinnati

Lexington

ENTUCKY

Google

TN Scale: 1:5M

US DOC | NOAA | NOS | NOAA Office of R Disclaimer | Privacy policy | Official Citation

# Request an ERMA Account

First Name	required	
Middle Name		
Last Name	required	
Phone	required	
Email Address	required Work email address required (not personal)	
Affilitation	affiliation ▼ required	Zoom Download Prin
Agency Represented	required Major government agency or company represented.	eference Features
contractor inf	formation —	y & Monitoring
Contractor	○ Yes ○ No required	a monitoring
Company (if y above)	es	sing pitats, & Managed An frastructure ucture
NOAA OR&R Sponsor*	required	y, & Natural Hazards
Incident Command Post (if applicable)		
Office Location (City, State)	required	
Notes		
	cancel submit	Coastal Respon ©2007 - 2017 Universi
		_

Login

Expand A

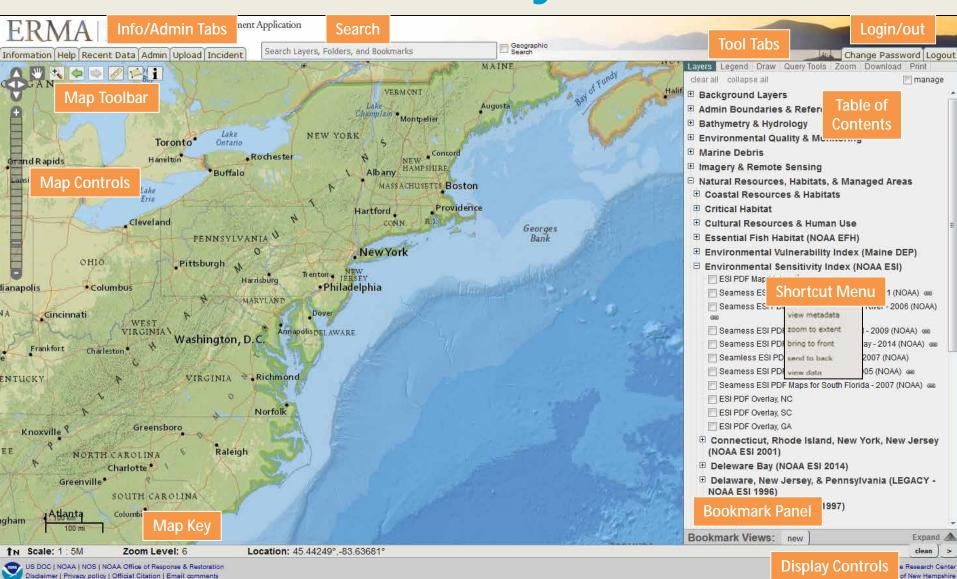
clean

Research Center of New Hampshire

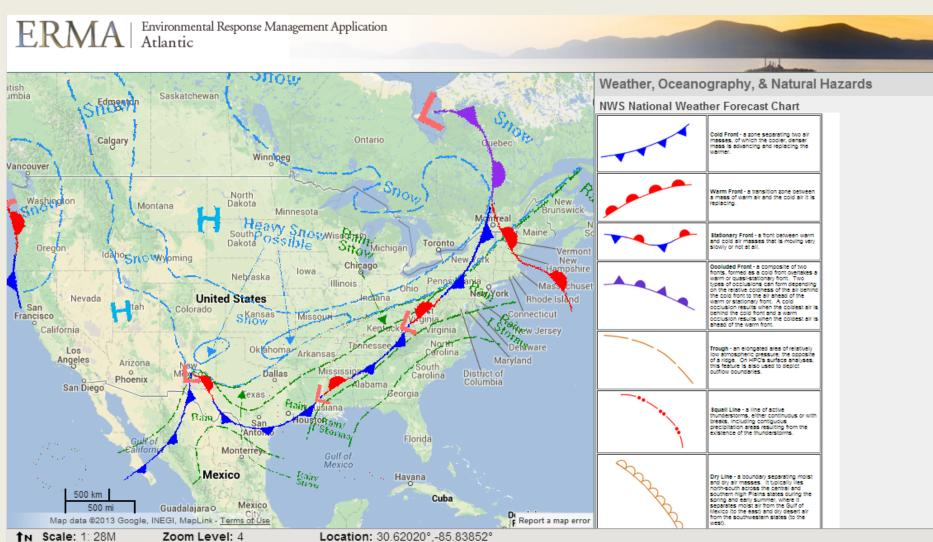
NOAA Office of Response & Restoration representative that suggested access to the site.

# **ERMA Layout and Data**

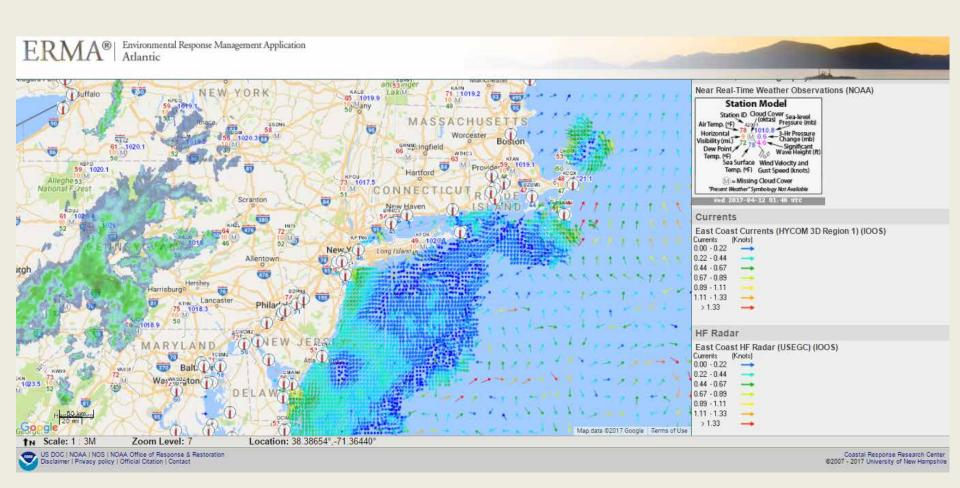
# **ERMA Layout**



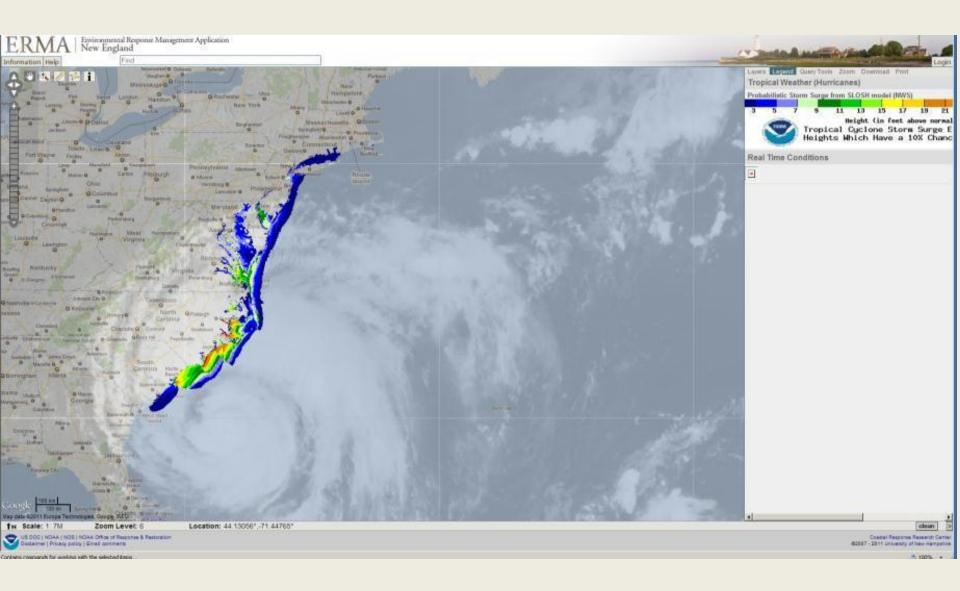
# **Current Weather Conditions**



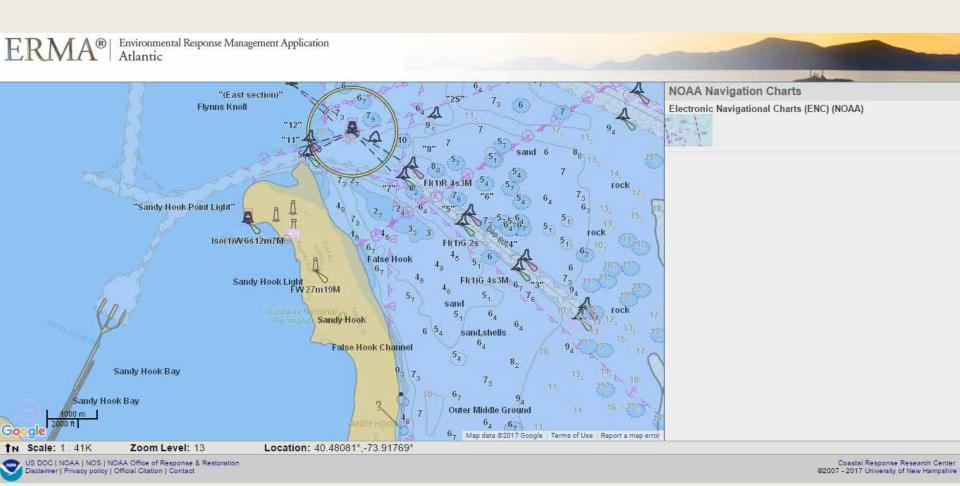
# **Current Near Real Time Weather**



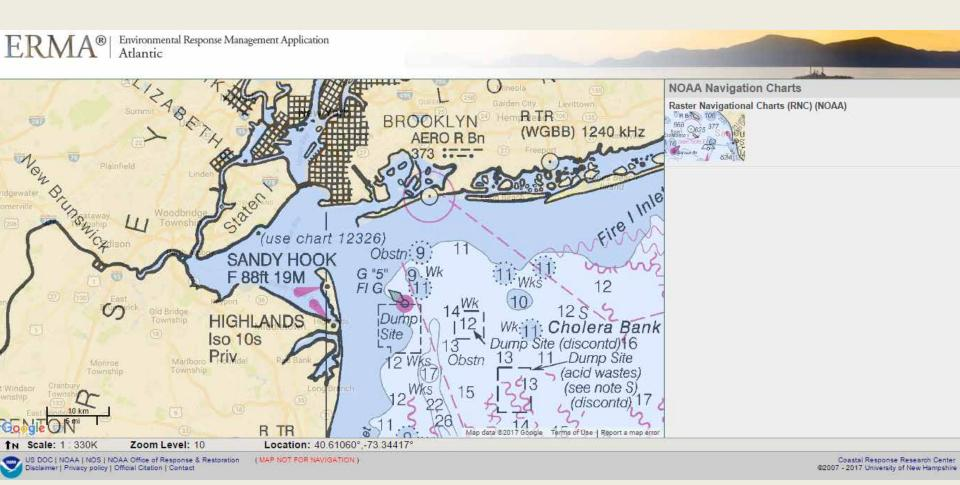
# **Model Output & Satellite Tracking**



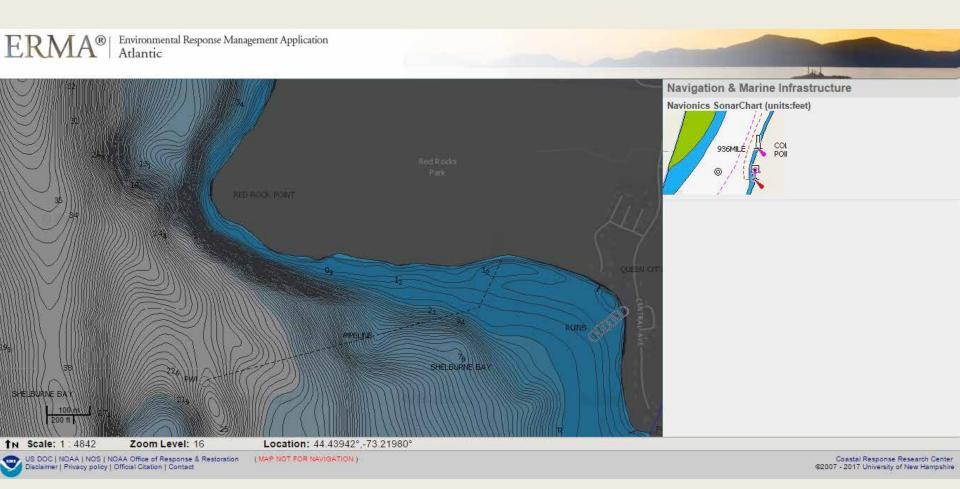
# **Navigational Charts (ENCs)**



# **Navigational Charts (RNCs)**

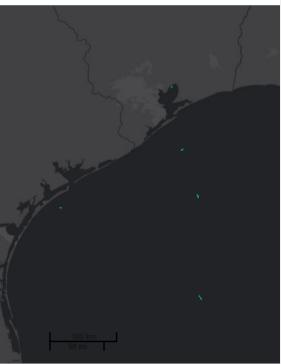


# Other Navigational Charts (Navionics)



### **Satell**

ERMA® Environmental Response Management Gulf of Mexico



TN Scale: 1:3M Zoom Level: 7 Lo

US DOC | NOAA | NOS | NOAA Office of Response & Restoration Disclaimer | Privacy policy | Official Citation | Contact

#### ☐ NESDIS Marine Pollution Surveillance Reports

- **⊞** March 2017
- ⊕ February 2017
- 🕀 🗌 January 2017
- ⊕ December 2016
- ■ November 2016
- **⊞** ☐ October 2016
- September 2016
- **⊞** August 2016
- **⊞** July 2016
- ⊕ May 2016

- 🕀 🗌 February 2016
- December 2015
- Movember 2015
- September 2015
- ⊕ August 2015
- **⊞** July 2015
- **⊞** May 2015
- ⊕ April 2015
- ⊕ March 2015
- **⊞** January 2015
- **E** 2014
- **E** 2013

# toring

#### oril 2017

SDIS Suspected Oil 10-April-2017 (0742 CDT)

- Possible Oil
- Possible Thicker Oil

:SDIS Suspected Oil 09-April-2017 (1134 CDT)

- Possible Oil
- Possible Thicker Oil

:SDIS Suspected Oil 08-April-2017 (1138 CDT)

- Possible Oil
- Possible Thicker Oil

:SDIS Suspected Oil 08-April-2017 (1138 CDT) B

- Possible Oil
- Possible Thicker Oil

:SDIS Suspected Oil 08-April-2017 (1138 CDT) C

- Possible Oil
- Possible Thicker Oil

:SDIS Suspected Oil 08-April-2017 (1138 CDT) D

- Possible Oil
- Possible Thicker Oil

:SDIS Suspected Oil 04-April-2017 (1901 CDT)

- Possible Oil
- Possible Thicker Oil

bruary 2017

Coastal Response Research Center ©2007 - 2017 University of New Hampshire

#### MARINE POLLUTION SURVEILLANCE REPORT





Analysis Provided by: The National Oceanic and Atmospheric Administration/National Environmental Satellite, Data and Information Service (NOAA/NESDIS)

REPORT DATE: APRIL 10, 2017 REPORT TIME: 1345Z (0945 EDT)

ANALYST: BOLL

DATA SOURCE: RADARSAT-2 MODE: ScanSAR Wide VV RESOLUTION: 100 meter (wide)

IMAGE DATE/TIME: 4/10/2017 1053Z (0653 EDT)

#### Legend



False-Positive Possible Oil (not oil)

Possible Thicker Oil

Coimbra Tanker Shipwreck: [40°24'4" N / 72"22'14" W ]

2.7 km<sup>2</sup>

Area of Possible Oil


#### CONFIDENCE: High

#### REMARKS:

Satellite analysis indicated a possible oil anomaly emanating from the known repeat leak source the sunken Coimbra Tanker off the coast of Long Island, NY. The anomaly was 1.7 NM in length and 0.5 NM in width.

Measured winds in the area were 10 knots and from the South. Modeled ocean currents were under 0.75 knots with variable directionality.

Confidence was High given the anomaly was connected to a point source, displayed a contrast to its surroundings, and appeared out of place.



Threats

se Research Center

of New Hampshire

ERN

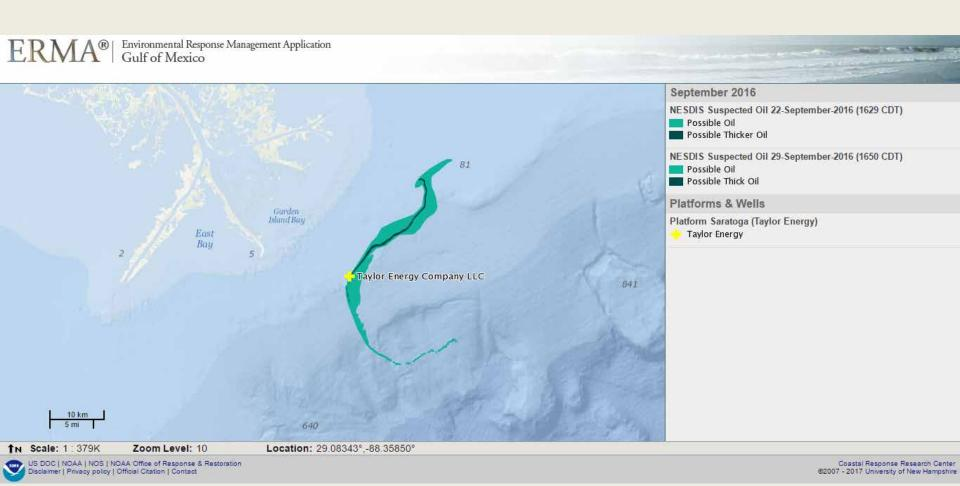




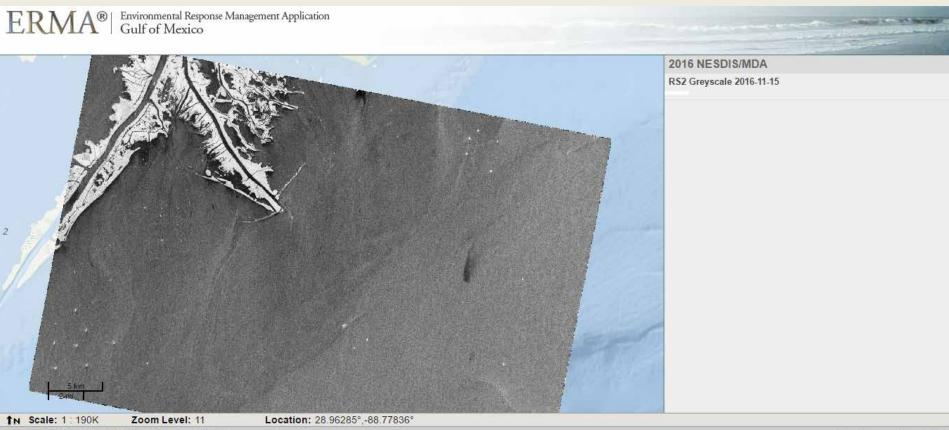




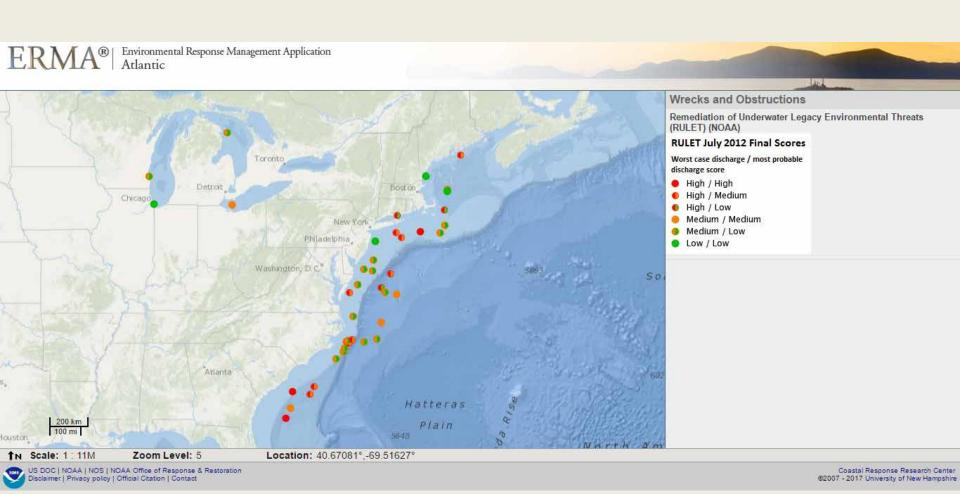
# **Satellite Tracking & Monitoring**



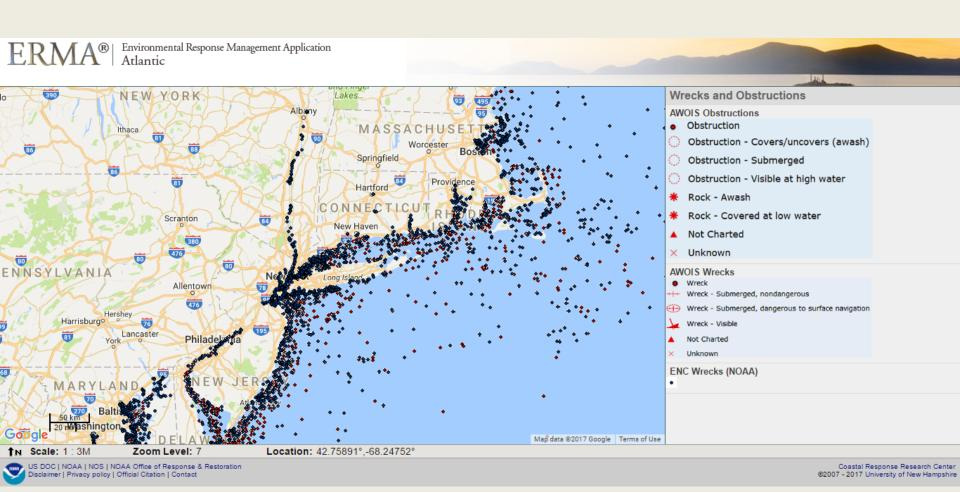
# **Remote Sensing Advances**



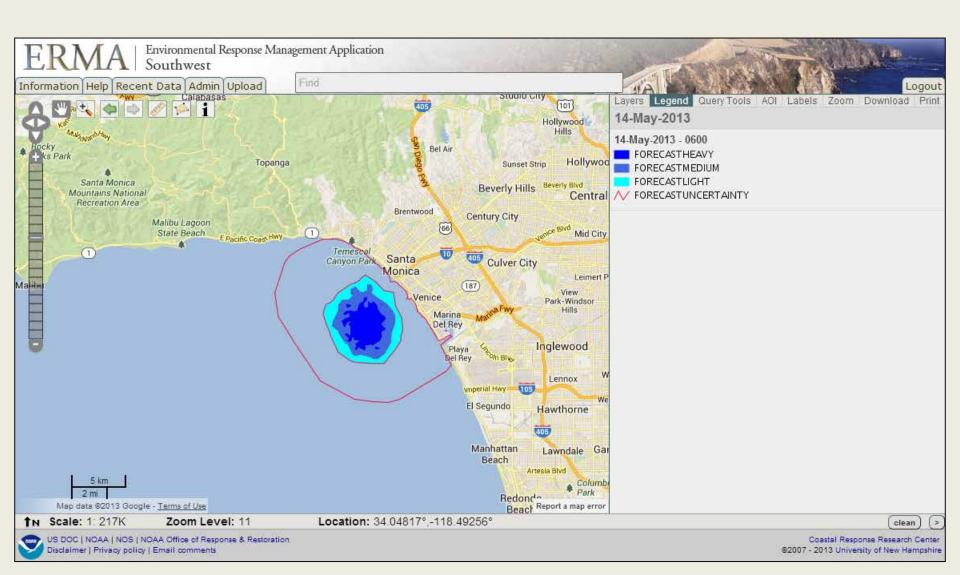
### **NOAA RULET**



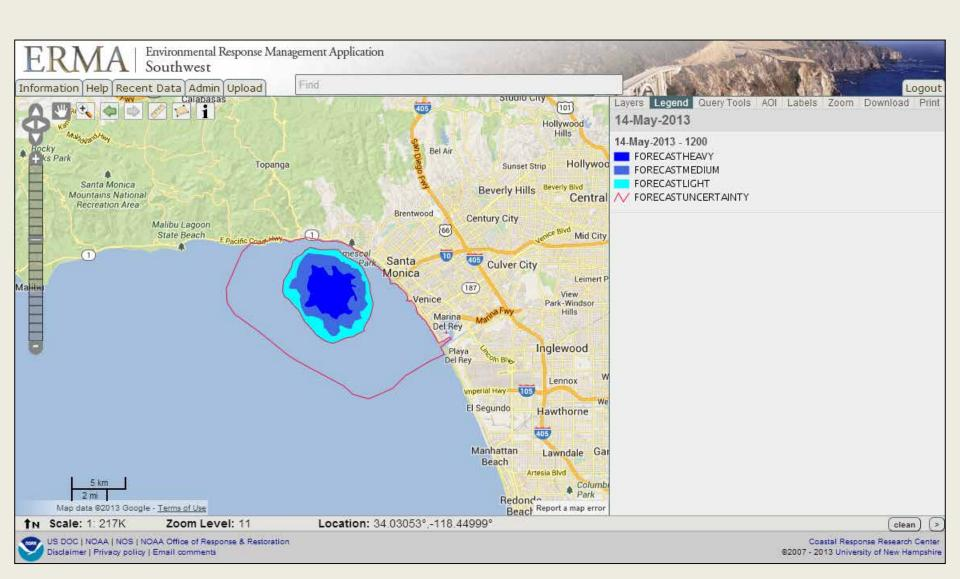
# Abandoned & Derelict vessels (ADVs)



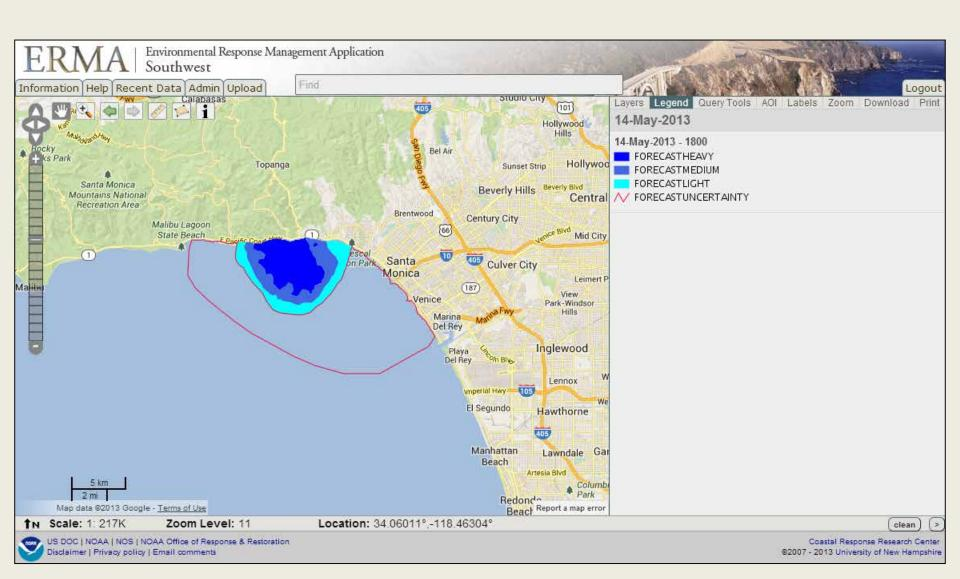
# **Trajectory Models**



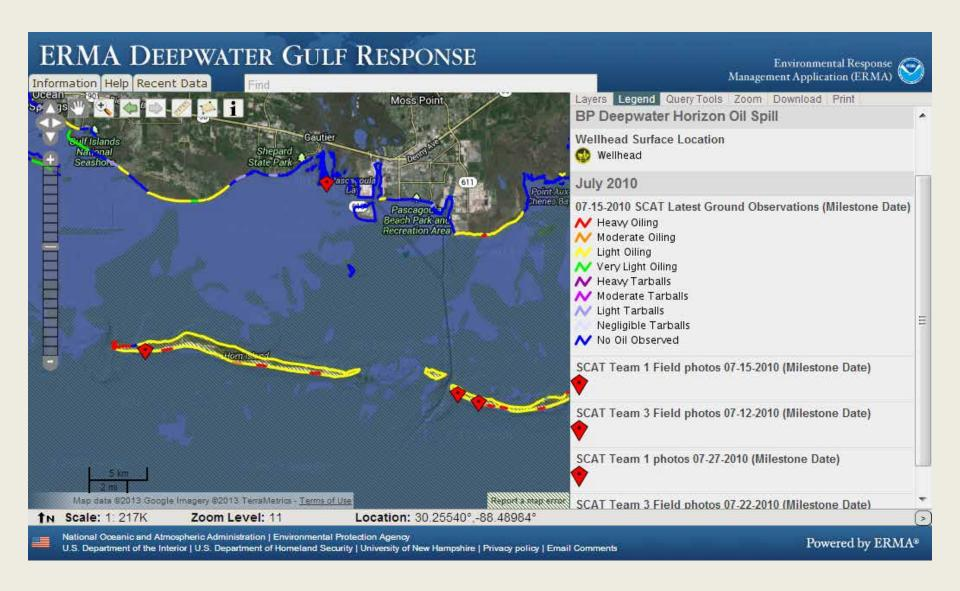
# **Trajectory Models**



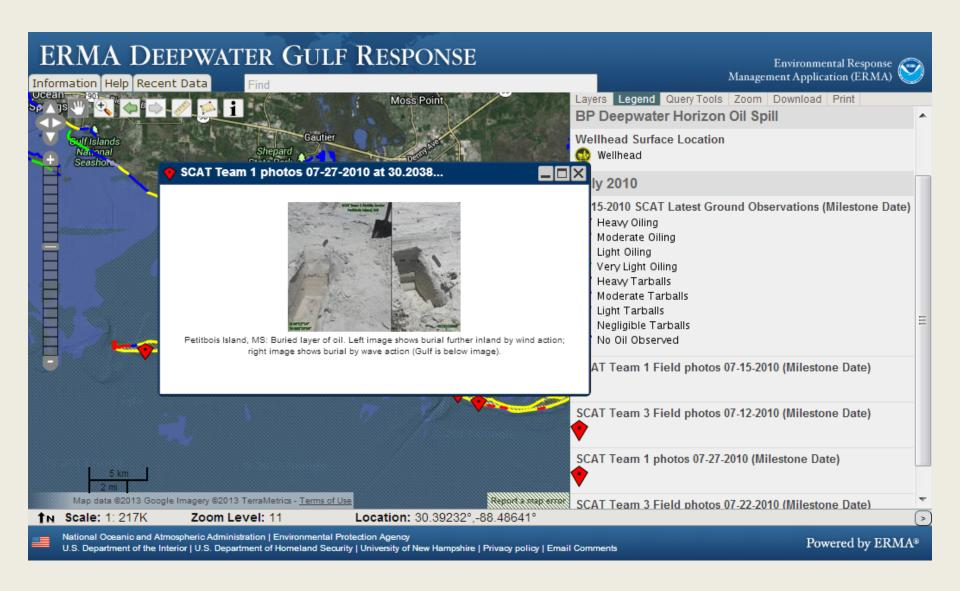
# **Trajectory Models**



#### **Shoreline Assessment & Photo Documentation**



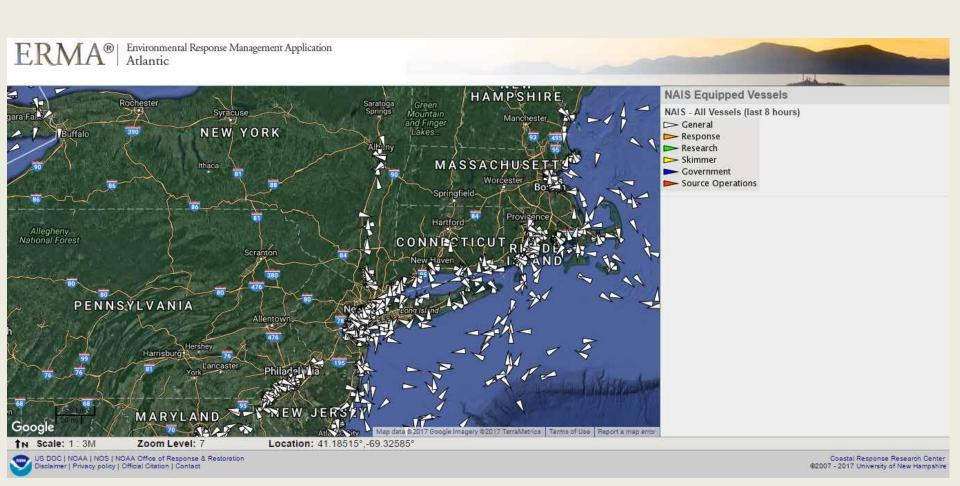
#### **Shoreline Assessment & Photo Documentation**



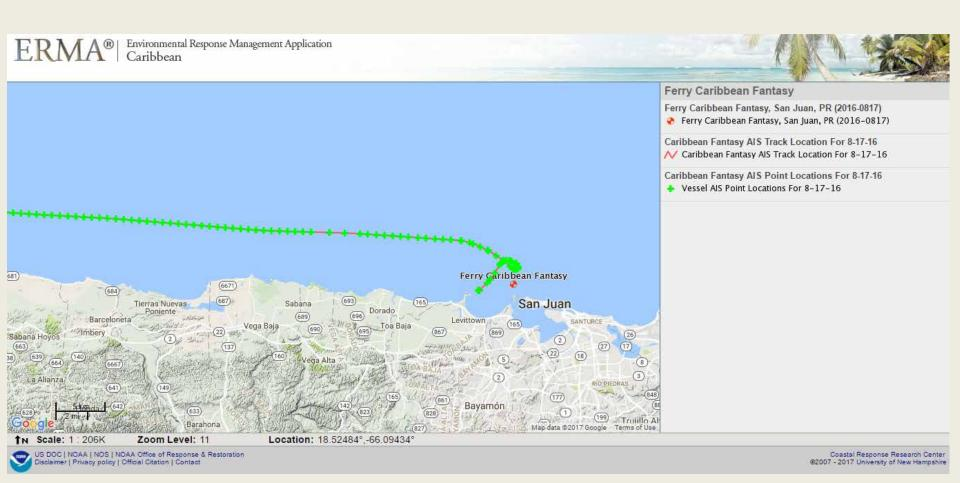
#### **Shoreline Assessment & Photo Documentation**



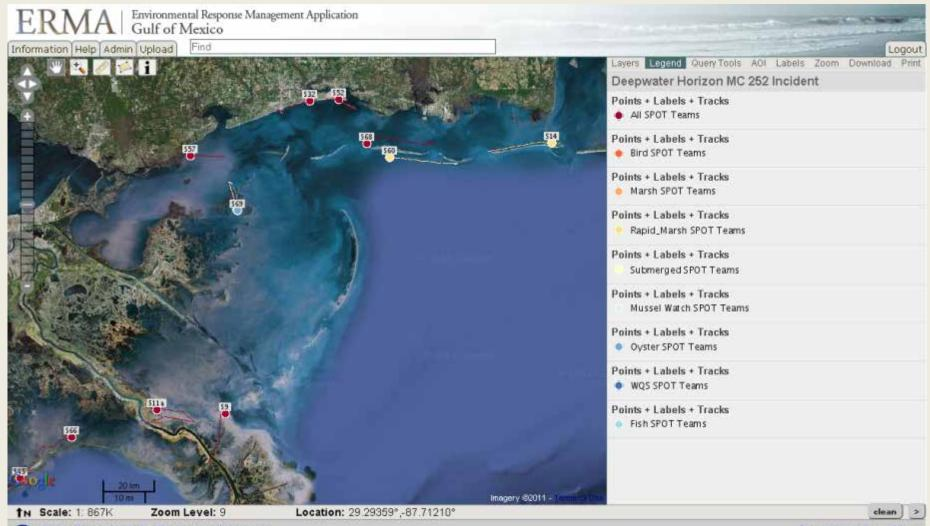
# Response and Research Ship Tracking



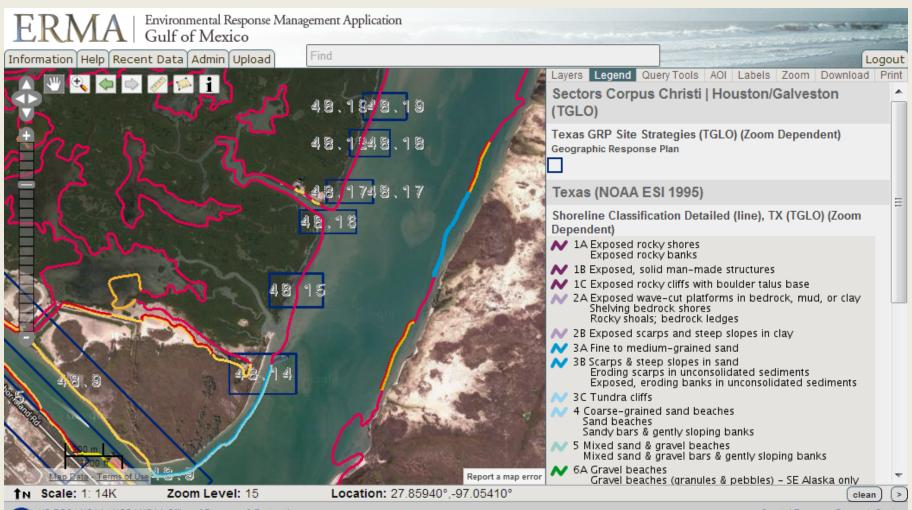
## Response and Research Ship Tracking



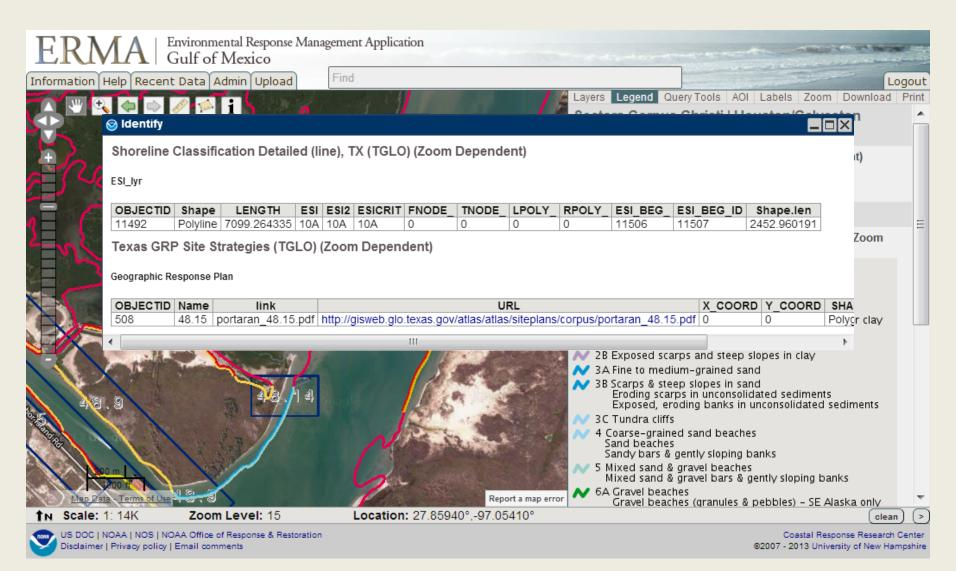
# Field Personnel Tracking



## **Area Contingency Plan Data**



## **Area Contingency Plan Data**

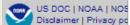




## **ERMA**

Information	Help	Rec
	•	•
	<b>⊗</b> lde	'nτ
	Sho	rel
	ESI_Iy	r
	OBJ	EC
<b>9</b> = [	1149	
N	Texa	as
	Geogr	api
	OBJ	EC
	508	_
	4	
	1	
3	0	
2 m	. 8	
35	18	
E STATE OF THE STA	1	

**†N** Scale: 1: 14K



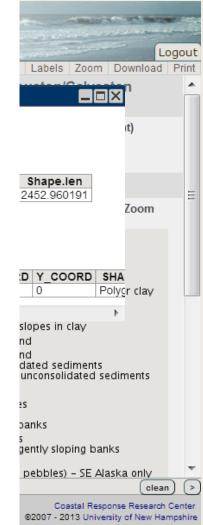
29. Prepared By:

Assignment List

#### . Incident Name 2. Operational Period (Date/Time) **Assignment List ICS 204-OS** 3. Branch 4. Division/Group 5. Operations Personnel Affiliation Contact #(s) Operations Section Chief **Branch Director** Division/Group Supervisor Resources Assigned This Period "X" indicates 204a attachment with special instructions Resource Identifier Leader Contact Info # # or Persons Reporting info/Notes/Remarks . Assignments Boom natural pass to prevent migration of oil from Lydia Ann Channel to the interior of Harbor Island Northeast. Provide daily boom maintenance during tide, wind and other climatological changes. Responders should note the adjacent Lydia Ann channel is highly trafficked. Often large shrimp boats, barges and other vessels throw high energy wakes in this area. 3. Site # 9. Quad Name 10. NOAA Chart # 11. TGLO Atlas Page # 12. County 11312-11314 48. Port Aransas 48.15 Port Aransas Aransas 14. Latitude 13. Site Information Location is on Harbor Island Northeast, on the west bank along Lydia Ann Channel. This 27°51'34.73" is a natural pass/slough along and between Lydia Ann Channel and the interior of Harbor 15. Longitude Island Northeast. Site encompasses fringe marsh including Smooth Cordgrass and Black Mangrove. 97°03'24.74" 16. Closest Boat Ramp 17. Distance From Ramp 18. Boat Type Port Aransas City Marina 0.9 NM Shallow Draft work boats 19. Directions From Sector Corpus Christi Mustang beach Alfbort, Port A. Take Hwy 35 north through Gregory-south on Hwy 361 to Aransas Pass, east on 21. Closest Helispot 361 approx. 5 miles to Port Aransas, TX. Boat access only. 23. Resources at Risk 24. Width of Inlet 22. Trustee/Contact Numbers Atlas Priority: 360 ft. USCG 361-888-3162 USCG Duty 25. Water depth 361-533-7166 TGLO 361-825-3300 High - high quality seagrass, birds TCEQ Environmental: 361-825-3100 1-2 ft. RCC 361-242-3113 26. Current High - salt and brackish marshes TPWD 281-842-8100 (24 hr) 27. # of Personnel Economic: NRDA 512-426-7291 USFWS 361-994-9005 High 2-4 28. Booming Strategy Recommendation Exclusion booming of natural pass/slough are along and between the Lydia Ann Channel and the interior of Harbor Island Northeast. Pass/slough is approx. 360' in width. Harbor Island Northeast

#### Restoration

ıta

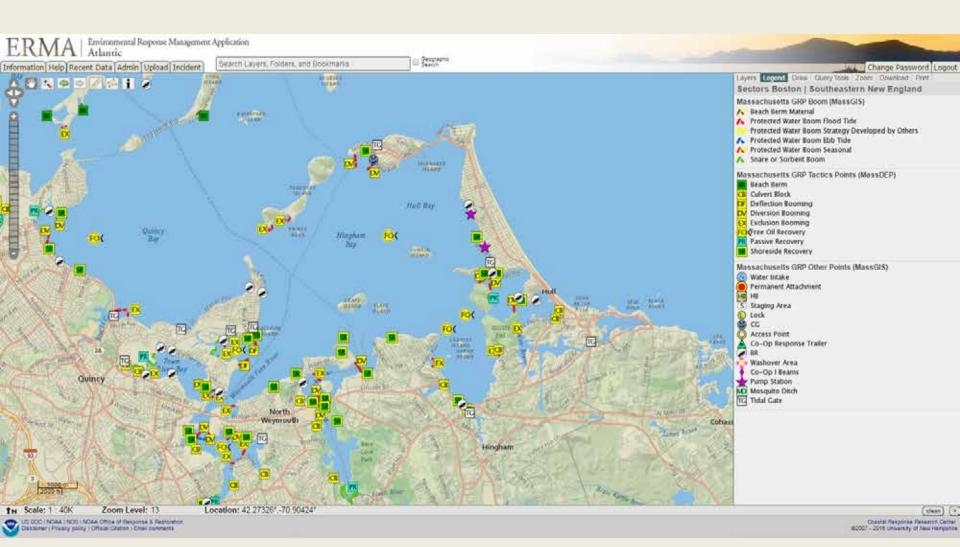


ICS 204 OS (Geographic Response Plan)

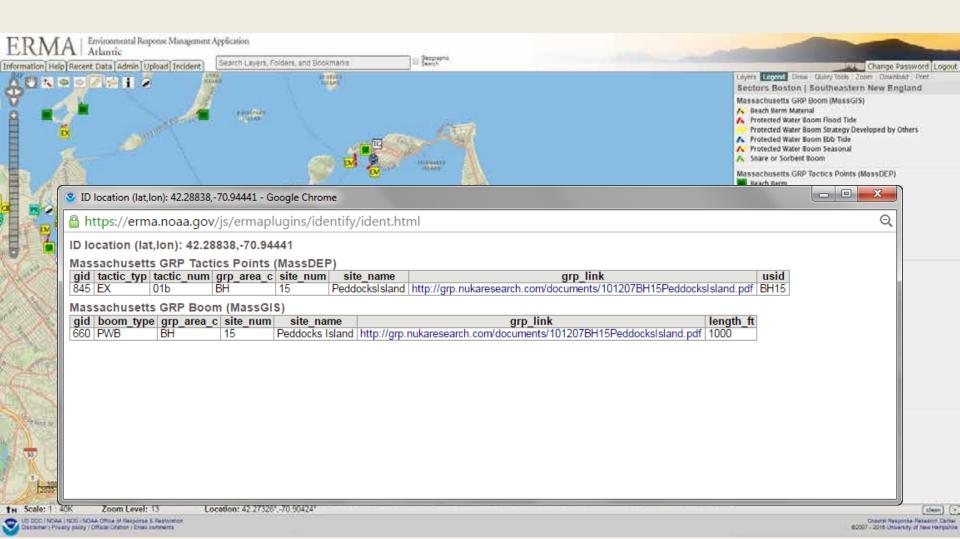
31. Reviewed by (OSC):

30.Reveiwed by (PSC):

### **Massachusetts GRP**




## **Massachusetts GRP**

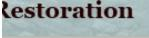




#### Boston Harbor Geographic Response Plan

Peddocks Island BH-15





Change Password Logout es Layout Draw Overy Took Zoom Download Print

tors Boston | Southeastern New England sachusetts GRP Boom (MassGIS)

Reach Berm Material

Protected Water Boom Flood Tide

Protected Water Boom Strategy Developed by Others Protected Water Soom Ebb Tide

Protected Water Boom Seasonal Snare or Sorbent Boom

sachusetts GRP Tactics Points (MassDEP)



massachasetts SIXI Tac gid tactic typ tactic num 845 EX 01b

Massachusetts GRP Boo gid boom type grp area 660 PWB BH

Zoom Level: 13

US DOC | NOAA | NOS | NOAA Office of Response & Resources Disclaimer | Privacy policy | Official Ocation | Brisis comments

TN Scale: 1 40K



1		^
BB Beach Berm	DF Deflection Booming	TG) Tide Gare
CB Curivert Block	EX Exclusion Booming	U Lock
DV Diversion Booming	Shoreside Recovery	Boat Rampi Branch Beach Berm N
PR Passive Recovery	Fine-oil Recovery	Dutfall

A total of 2 State Response Trailers are required to i Responders should always consider on-scene conditions before deple under certain conditions. Responder safety should always be the firs been designed to mitigate a potential off-shore or off-site release that other types of spills these tactics will likely require significant modifica

Version: December 2010 Page 1 of 4

Nuka R

See BH-14

Response Resources

6-8 total (1 vessel operator + 1

3-4 total (1 vessel operator + 1

responder per vessel, 4

shoreside responders) Tending

responder per vessel, 2

shoreside responders)

Equipment (Both sites) 2000 ft 18" boom

8 anchor systems

4 anchor stakes

Personnel/Shift

Personnel/Shift

Vessels

2 skiffs

Vessels

1 skiff

boat.

NOAA Chart 13270

Deployment

BH-15-01

Staging Area	Resources Protected	Special Considerations
Site Access		
There possible site	Marine Mammals -	Vessel master should have
access from the dock	Atlantic White Sided	local knowledge.
at the Northeastern	Dolphin, Harbor Porpoise,	_
tip of the island.	Harbor Seals	Rare plants are located on
Recovery materials		Prince Head (indicated by
will need to be	Fish - Finfish	cross-hatching). No
brought to the site by		recovery tactics should be

Birds = Shorebirds, Seabirds, Nesting Sites

Invertebrates - Lobster,

crab, shrimp, shellfish Threatened Species -Rare Plants

Human Use - Beach

Habitat - Beach, Marsh/Swamp, Rocky, Riprap, Tidal Flats

stationed here.

erations

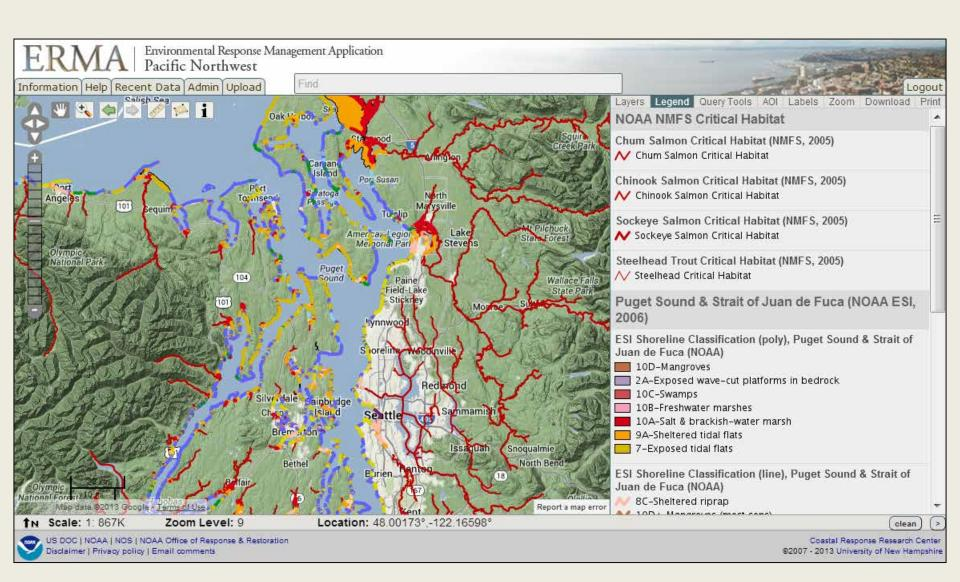
Tested: not yet

Consider the time of year and relative presence of recreational boats when preparing to implement these strategies. Consult with the local harbormaster to develop a plan to address the presence of recreational boaters, Consider encouraging the immediate

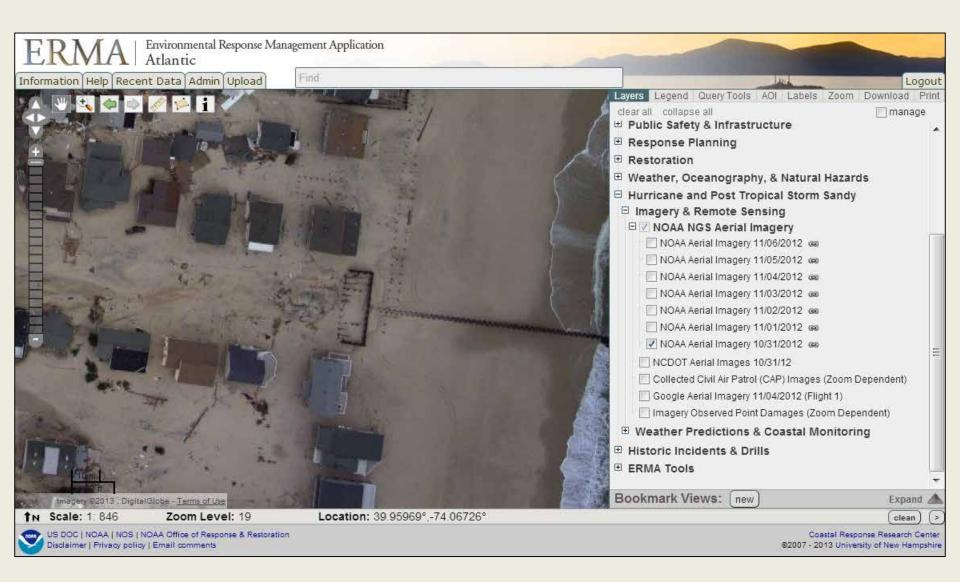
removal of recreational boats from target areas in the event of a spill if time allows.



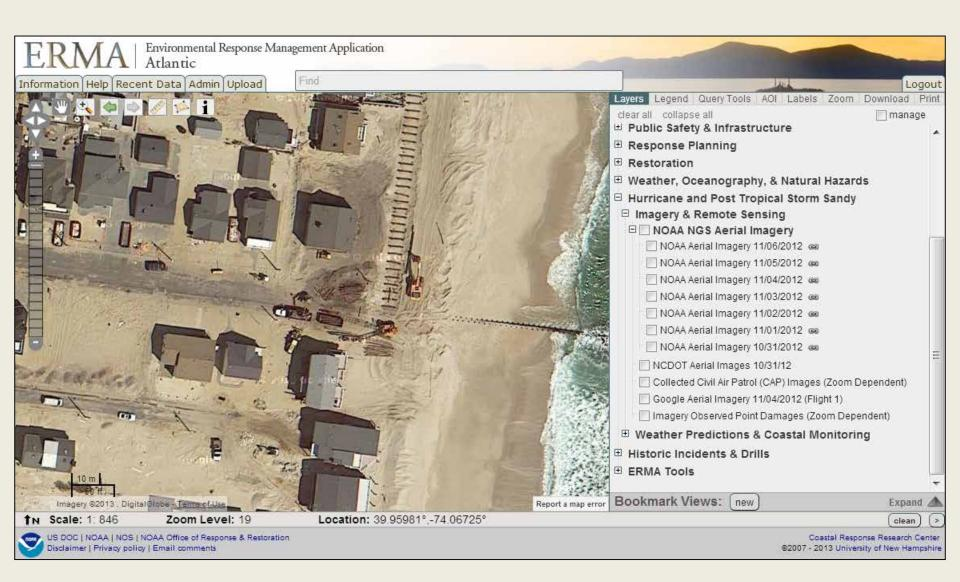
#### **Resources at Risk**



## Response Imagery



## Response Imagery



## **RMP Facilities**

Environmental Response Management Application

ID location (lat,lon): 41.06577,-74.66496

Add Selected Features To Query Tab (Polygons Only)

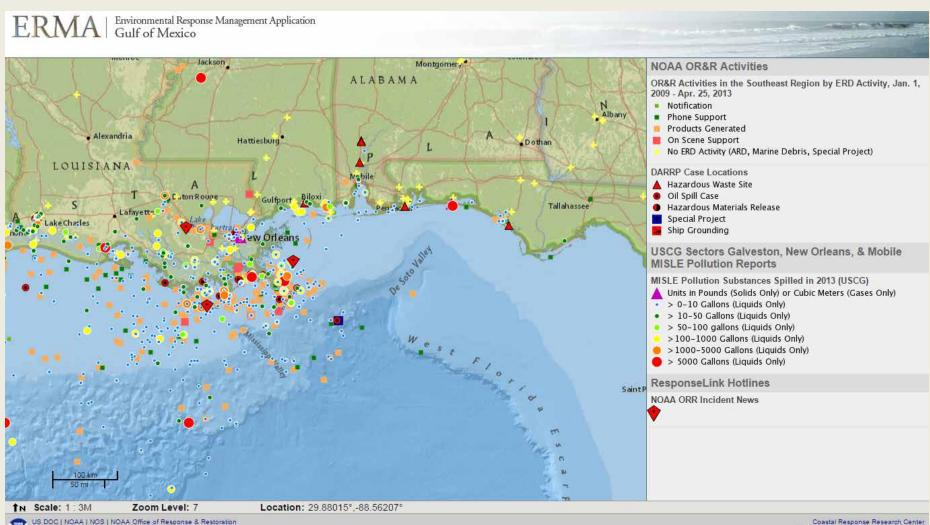
Risk Management Plan Facilities (EPA) (RMP as of 01-01-2017)

KISK	management	Plan Faciliti	ies (EPA) (Ki	MP as o	1 01-01-	2017)	•											
gid	epafacilit	facilityid	name	street	street2	city	state	zip	lat	long	url	facphone	emergpocph	emergpocpi	phone24	operatoma	chemicalna	quantity
558	100000135524	1000022659	Diversified CPC International, Inc.	Houses Corner Rd		Sparta	NJ	7871	41.0633330000	-74.6655560000		0.00000000000	9733837869.00		9733837869.00	Case Schipper	Isobutane [Propane, 2- methyl]	469900.000000
559	100000135524	1000022659	Diversified CPC International, Inc.	Houses Corner Rd		Sparta	NJ	7871	41.0633330000	-74.6655560000		0.00000000000	9733837869.00		9733837869.00		Methyl ether [Methane, oxybis-]	90000.0000000
560	100000135524	1000022659	Diversified CPC International, Inc.	189 Houses Corner Rd		Sparta	NJ	7871	41.0633330000	-74,6655560000		0.00000000000	9733837869.00		9733837869.00	Case Schipper	Difluoroethane [Ethane, 1,1- difluoro-]	600000.000000
561	100000135524	1000022659	Diversified CPC International, Inc.	189 Houses Corner Rd		Sparta	NJ	7871	41.0633330000	-74.6655560000		0.0000000000	9733837869.00		9733837869.00	Case Schipper	Propane	423400.000000
562	100000135524	1000022659	Diversified CPC International, Inc.	Houses Corner Rd		Sparta	NJ	7871	41.0633330000	-74.6655560000		0.00000000000	9733837869.00		9733837869.00	Case Schipper	Butane	340480.000000

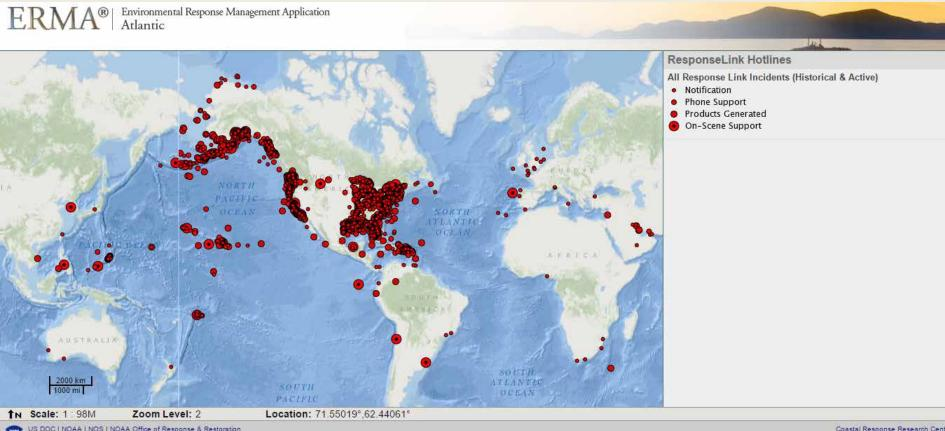


Location: 43.06549°.-69.02784°

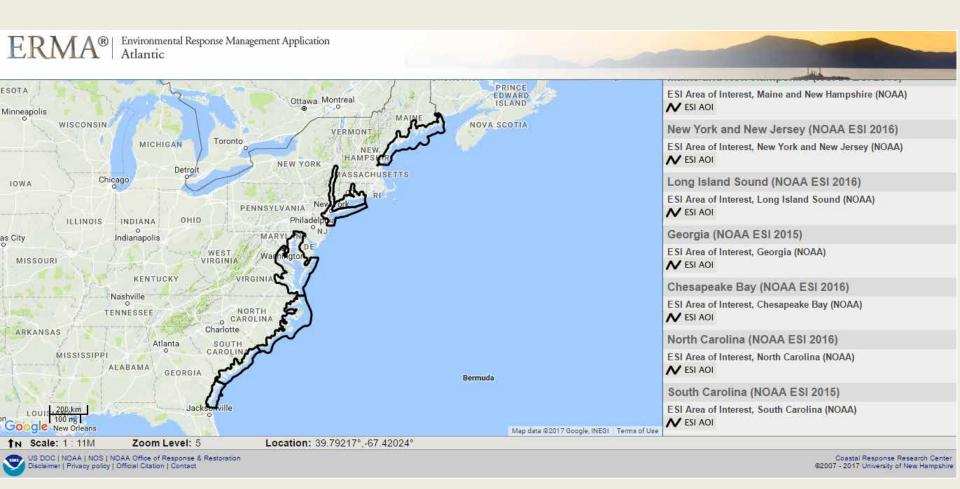
# Regional Spill Response History



# Regional Spill Response History



## **NOAA ESI Updates**



# **ESI Imagery**



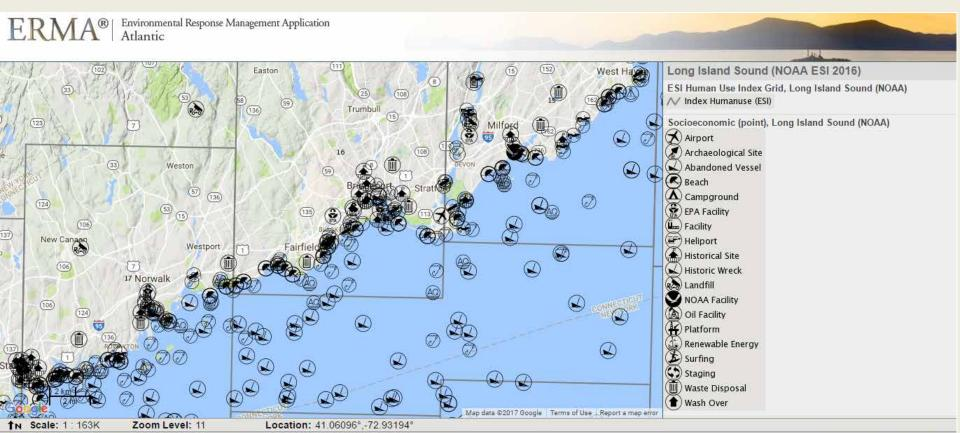


US DOC | NOAA | NOS | NOAA Office of Response & Restoration Disclaimer | Privacy policy | Official Citation | Contact |
Disclaimer | Privacy policy | Official Citation | Contact

Coastal Response Research Center @2007 - 2017 University of New Hampshire

©2007 - 2017 University of New Hampshire

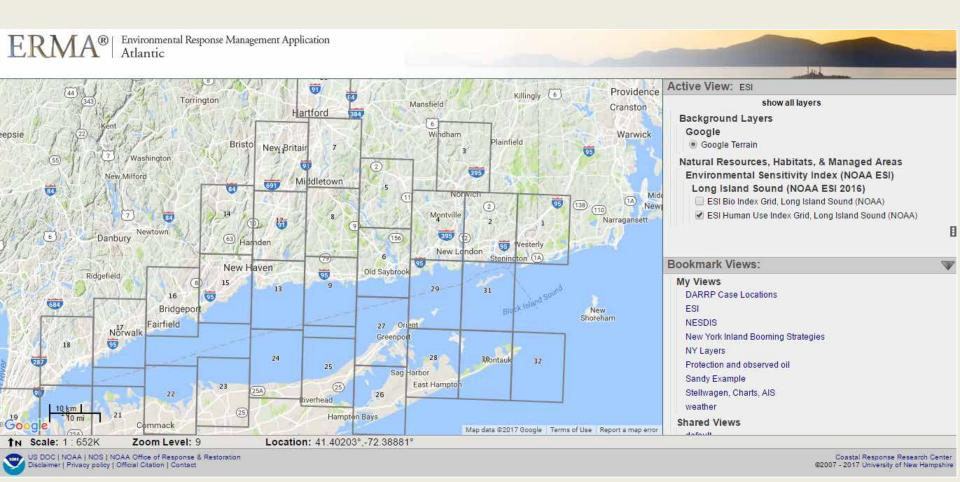
## **ESI Human Use**

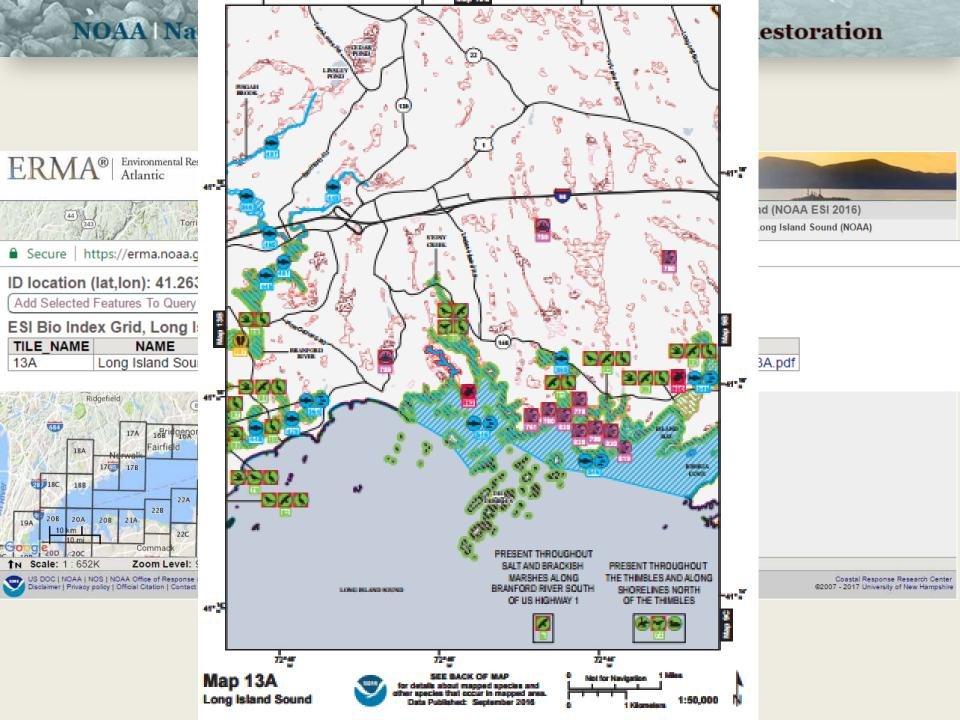


US DOC | NOAA | NOS | NOAA Office of Response & Restoration Disclaimer | Privacy policy | Official Citation | Contact

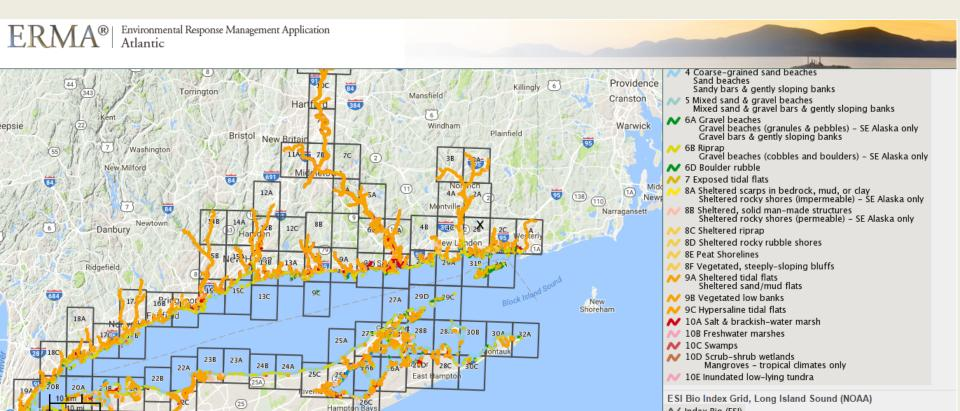
Coastal Response Research Center @2007 - 2017 University of New Hampshire

### **ESI Human Use Index**





## **ESI Updates Long Island**



Location: 41.85983°,-71.31215°

Map data @2017 Google Terms of Use Report a map error

Zoom Level: 9

**†N Scale:** 1:652K

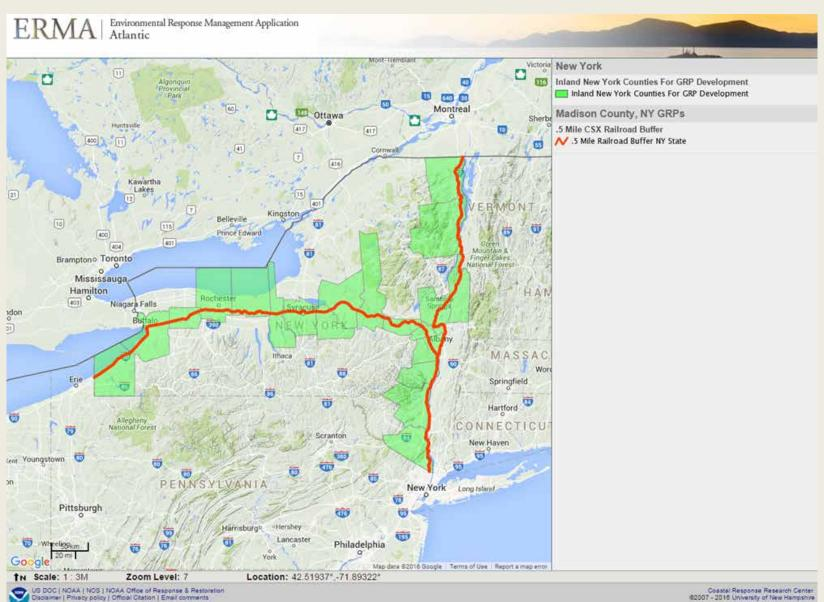
✓ Index Bio (ESI)

## **Inland & Coastal GRP Efforts**

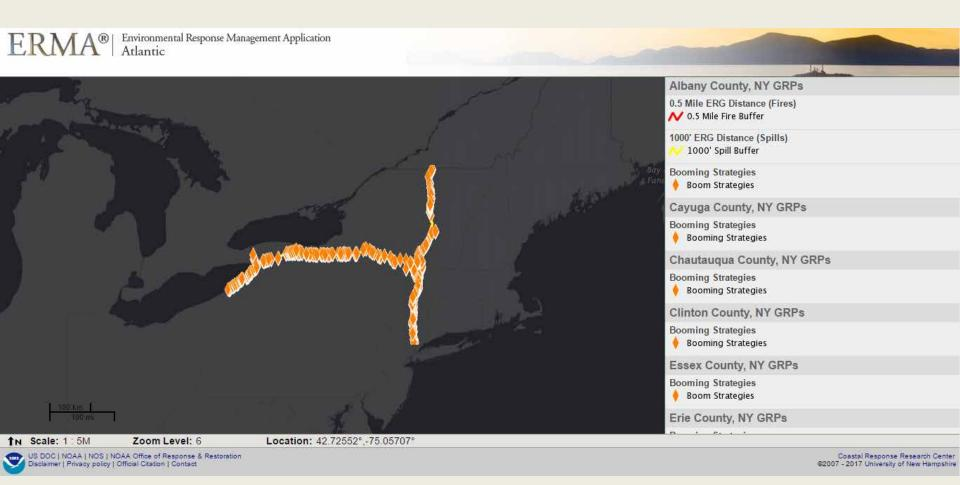
- EPA & NYSDEC: Inland rail GRP data ingest and distribution through ERMA.
  - Update base data to support GRP strategies.
- BSEE: Inventory, ingest, and deliver current GRP data via ERMA.

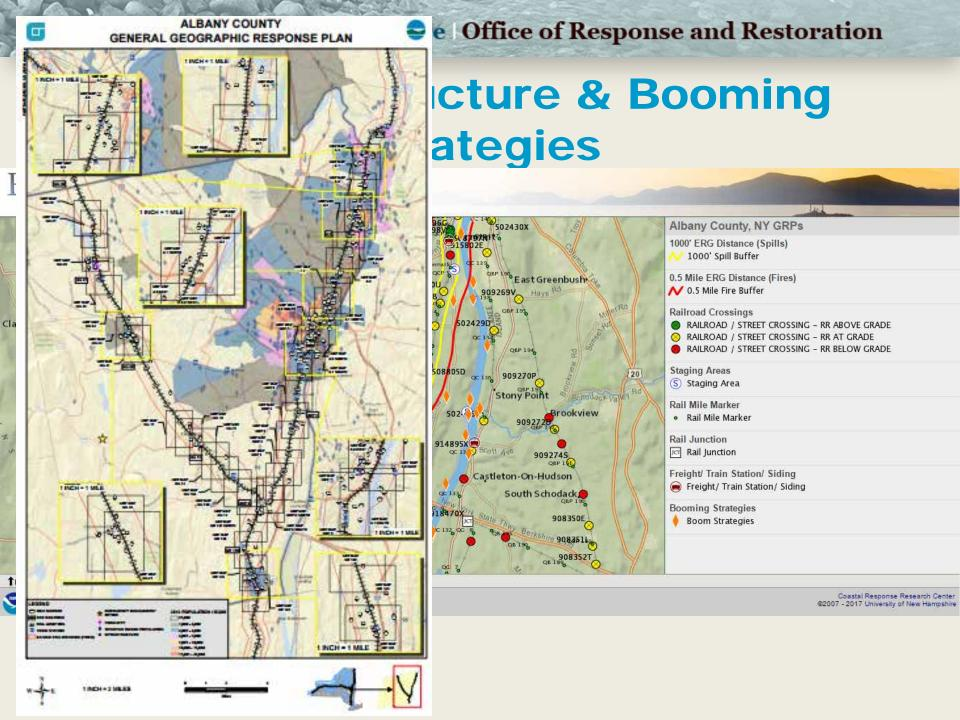
ERMA provides centralized access to GRPs for viewing and consumption by download, map services, or directing to authoritative source.

## **Inland Rail GRPs in ERMA**

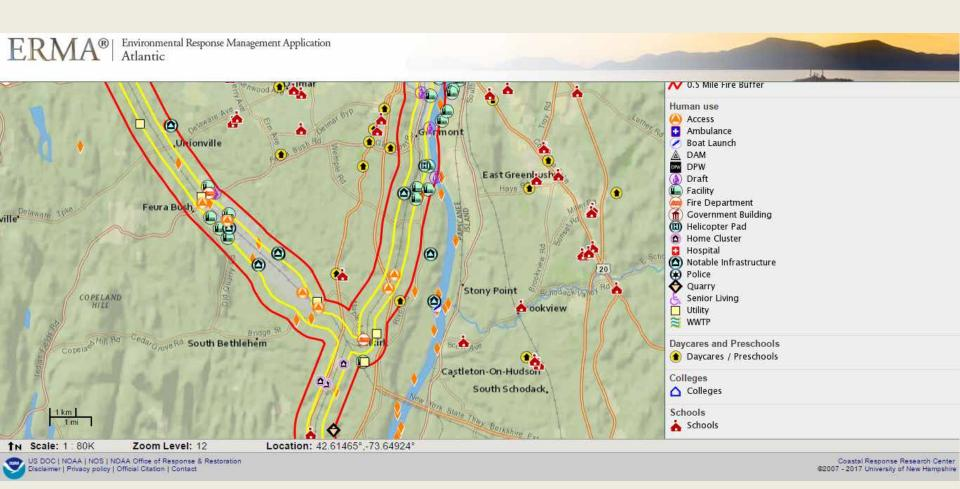


#### **Inland Rail GRPs in ERMA**

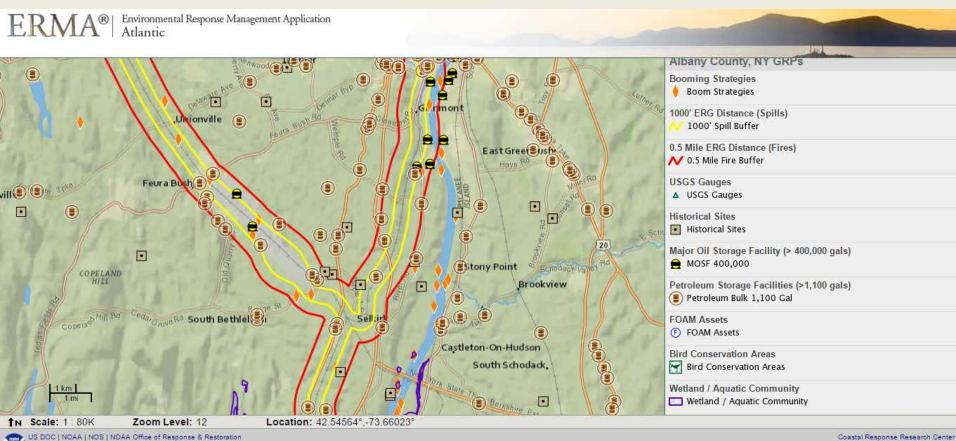




# **Human Use & Booming Strategies**



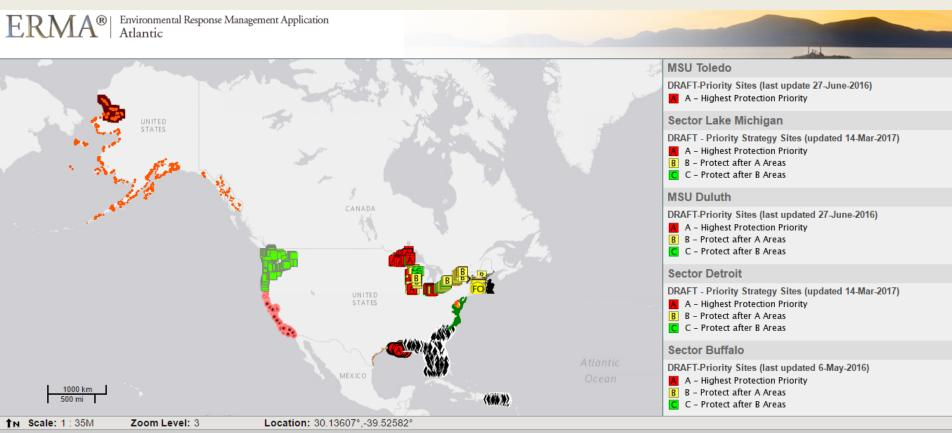
# **Non-Rail & Booming Strategies**



# **Ongoing Inland Rail Work**

- Add supporting metadata
- Finalize Bookmarks for quick access
- Final review of data
- Make appropriate data public

#### **Coastal GRP Effort in ERMA**



## **Coastal GRP Effort in ERMA**

USCG District	USCG Sector	In ERMA	Date (Creation/Update)
One	Northern New England	Yes	2014
	Boston	Yes	2016
	Southeastern New England	Yes	2016
	New Haven/New London CT	In Process	TBD
	New York	In Process	TBD
	Long Island Sound	In Process	TBD
Five	Maryland NCR	Yes	2016
	Delaware Bay	Yes	2016
	Hampton Roads	Yes	2011
	North Carolina	Yes	2016
Seven	Charleston	Yes	2015
	Jacksonville	Yes	2011
	Key West	Yes	2011
	Miami	Yes	2011
	San Juan	Yes	2011
	St. Petersburg	Yes	2011
Eight	Mobile	Yes	2011
	New Orleans	Yes	2015
	Corpus Christi	In Process	TBD
	Houston/Galveston	In Process	TBD
	Lower Mississippi River		NA NA
	Ohio Valley		NA NA
	Upper Mississippi River		NA NA
Nine	Buffalo	Yes	2016
	Detroit	Yes	2016
	Lake Michigan	Yes	2016
	Sault Sainte Marie	Yes	2016
Eleven	Humboldt Bay	Yes	2013
	San Francisco	Yes	2013
	Los Angeles/Long Beach	Yes	2013
	San Diego	Yes	2013
Thirteen	Puget Sound	Yes	2016
	Columbia River	Yes	2016
	North Bend	Yes	2016
Fourteen	Honolulu		NA NA
	Guam	Yes	2016
Seventeen	Anchorage	Yes	2014
	Juneau	Yes	2014

## **Standard Attributes**

Arctic WA/OR RRT		Pending WA/OR	CA/OSPR	TXGLO	SecNOLA	FWRI/District 7	Sector Boston (MA	ME-NH Geographic Respons	se Strategy	
Objectid	Gid	Strategy_ID	gid	objectid	gid	objectid	gid	gid		
trategy id	grp planning	Strategy_Name	latdd	name	priority	site id	grp_link	id		
trategy name	state	Strategy_Status	londd	link	priogisseg	spring protection priority	shape length	strategy		
reation date	label	Strategy_DateTime	acp num	url	priogislab	summer protection priority	shape area	implement		
uthor	latitude	Strategy_Priority	site num	x_coord	priopdflab	fall protection priority	grp area c	location		
lescription	longitude	Strategy_Type	site name	y_coord	sitename	winter protection priority	site num	town		
esponse resources	boom length	Date	pri code	shape	alias	site description	site name	shape area		
ield survey date	strategy	GRP_Name	area photo	shape area	description	general location description	pdflink3	pdf_url		
eld deployment date	resource covered	Site_Access	google map	shape length	parish	sector				
hape	objective	Boat_Required	acp page		quadname	county				
hate.starea()	created date	Staging_Code			quadnumber	SCAT division				
nape.stlength()	modified date	Staging_ID			milemarker	managed area				
	created by	Staging_Name			managedyn	latitude (dd)				
	modifide by	Boom_Length			lat_dmslab	longitude (dd)				
	grp link	Boom_Type			lon_dmslab	latitude (dms)				
		Resource_Protected			strategy	longitude (dms)				
		Watercourse_Description			waterbtype	grp map number				
		Objective_Description			curwaveact	grp map name				
		Implementation_Descriptio	n		waterbwidt	esi map number				
		Equipment_Description			waterbodyopen	esi map name				
		Address_Num			safetyconc	noaa nautical chart number				
		Address_Dir			areaaccess	noaa nautical chart name				
		Adress_Street			stagingarea	usgs quad number				
		Address_City			collection	usgs quad name				
		Address_Zip			esi_code	contact information				
		County			esi_description	contact information (cont)				
		State			rarcomment	shoreline type				
	Lat_DD				contact	shoreline type (cont)	0.00			
		Long_DD Marker			contactsp	habitats	GRP = I	Attributes #		
					submitby	habitats (cont)	ON - Attributes			
		GRP_Link			submitdate	wildlife	A 11			
					statesubmi	wildlife (cont 2)	Arctic WA/OR 3		12	
					statecomment	wildlife (cont 3)				
					latitude	threatened/Endangered species			1 /1 [	
					longitude	threatened/Endangered species (			31/15	
					point_x	socio-economic resources at risk	V V V V		., .	
					point_y	socio-economic resources at risk	$C \Lambda / \Omega C \Gamma$	טר	1/	
					lat_dmscal	staging areas	CA/OSF	1K	1(	
					lon_dmscal	collection points				
					priorsegnum	area access	TXGLO		Ω	
					parishabre	spill risks	INGLU		9	
					dotnumber	response resources				
					pardotlabe	response resources (cont)	SecNOLA		44	
					quadlabel	tidal range (feet)			44	
						average current velocity (knots)				
						minimum boom length (feet)	FWRI/D	) /	5	
						booming method	I VVIXI/L	<i>)</i>	J	
						boom type	1		_	
						protection strategy	Sec Ros	ston (MA)	8	
						protection strategy protection strategy (continued 2)		U		
						protection strategy (continued 2)	N // / / N / I /	CDC	_	
						protection strategy (continued 3) protection strategy (continued 4)	ME/NH	I (¬KS	8	
						protection strategy (continued 4)			9	

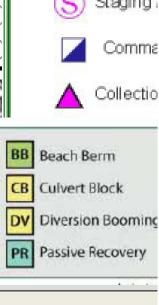
ease of protection shape

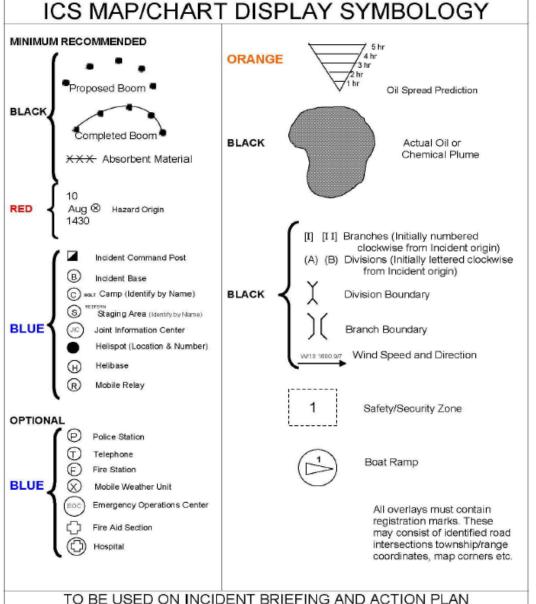
signature

#### MAP/CHART SYMBOLOGY

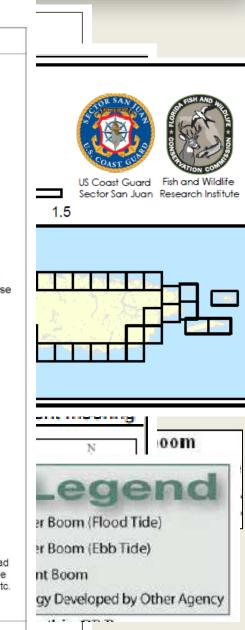


NOAA



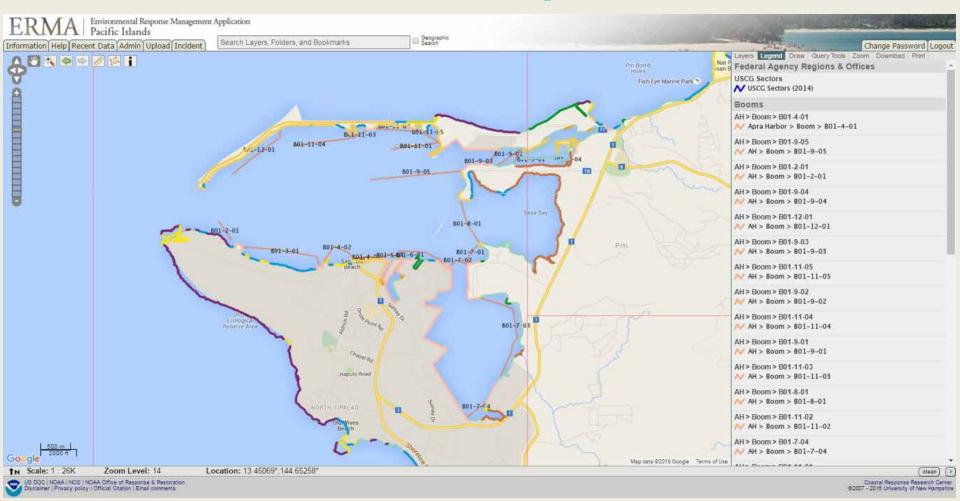


MAPS/CHARTS



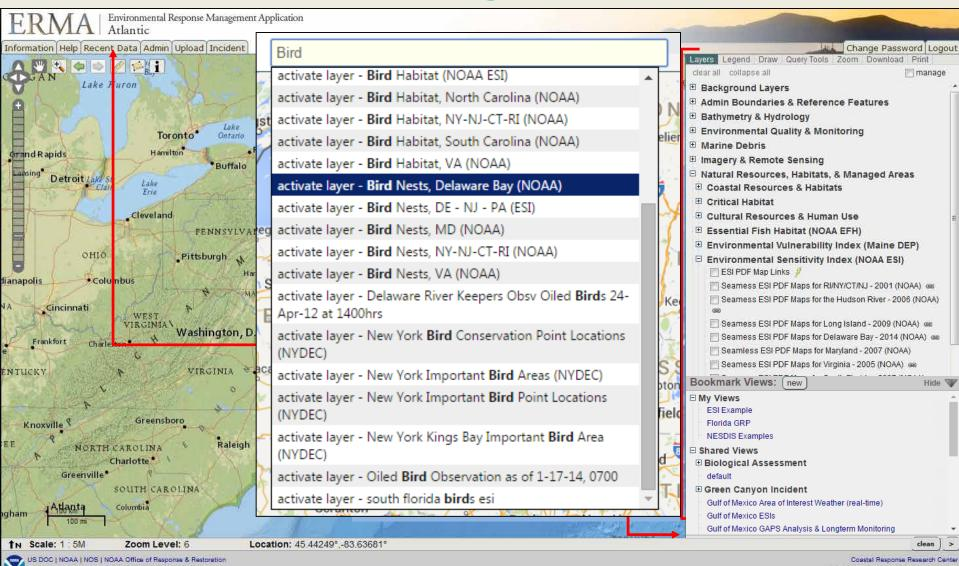
Restoration

## **GRP Development**

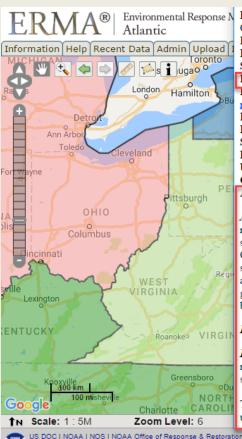


# **ERMA Tools & Development**

# Finding Data



#### Metadata



Parent Folder: Admin Boundaries & Reference Features>Federal Agency Regions &

Offices

Layer Name: EPA Region Boundaries

Layer Sensitivity: Public

Sites: All

Full Metadata: metadata

ERMA WMS Capabilities: https://ermanoaa.gov/maps/wms/17884?

request=getCapabilities&service=WMS
Last Modified: 2016-12-09 19:09:20-05

Last Modified By: Bodnar, Jill (NOAA/ORR, Genwest)
Shapefile: Environmental\_Protection\_Agency\_EPA\_Regions

Date Uploaded: 8/25/2016 1:43 pm Uploaded By: Eckhardt, Nicolas (NOAA)

Geometry: POLYGON
Additional Information:

Abstract: This dataset represents delineated EPA Region boundaries. EPA has ten regional offices across the country, each of which is responsible for several states and in some cases, territories or special environmental programs. This Shared Enterprise Geodata and Services (SEGS)dataset was created by U.S. EPA using 2011 TIGER/Line state boundaries from the U.S. Census Bureau. The core mission of SEGS is to provide a single point of ownership for geospatial datasets that are national in extent and of general use to all EPA users and to make those datasets available through channels that best meet user needs.

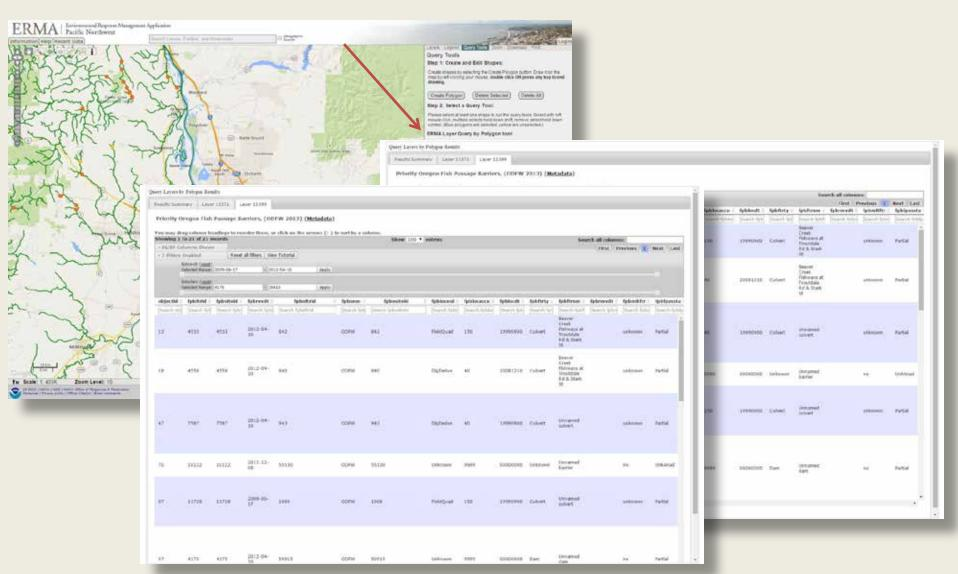
Purpose: This dataset represents delineated EPA Region boundaries.

**Description:** This dataset represents delineated EPA Region boundaries. EPA has ten regional offices across the country, each of which is responsible for several states and in some cases, territories or special environmental programs.

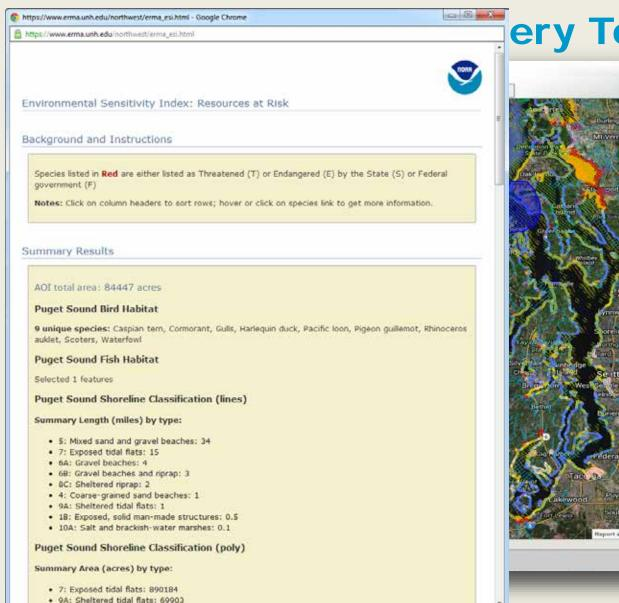
This Shared Enterprise Geodata and Services (SEGS)dataset was created by U.S. EPA using 2011 TIGER/Line state boundaries from the U.S. Census Bureau. The core

Change Password Logou Layers Legend Draw Query Tools Zoom Download clear all collapse all manage Background Layers Admin Boundaries & Reference Features □ Federal Agency Regions & Offices Civil Works District Boundaries (USACE, 2010) EPA Office Facilities EPA Region Boundaries EPA view metadata ictional Boundary Line (EPA, 2004) EPA zoom to extent ictional Boundary Polygon (EPA) EPA bring to front ictional Boundary Line (EPA, 2004) ☐ EPA send to back ictional Boundary Polygon (EPA) 😅 Water Boundary (EPA) Boundary (EPA) EPA----FEMA Recovery Offices (HSIP 2015) FEMA Regions FEMA Regional Headquarters (HSIP 2015) Military Bases, Long Island Sound National Park Service boundaries (NPS) @ NOAA DARRP Regions NOAA ENS Users and Locations ENS Users Range Polygons NOAA Locations Bookmark Views: new Expand

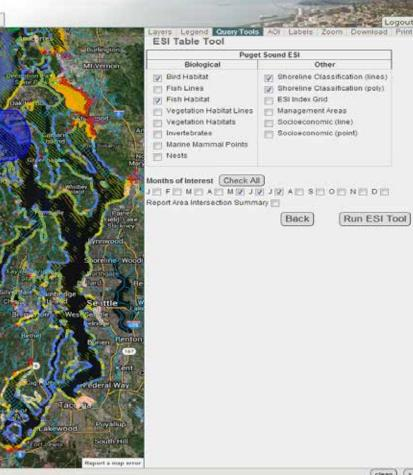
#### **Data Queries in ERMA**



## **Environmental Sensitivity Index**

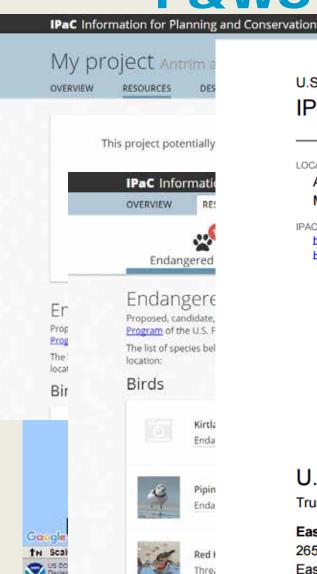


ery Tool



Coastal Response Research Center 82007 - 2013 University of New Hampshire

## **F&WS IPAC Query Tool**



U.S. Fish & Wildlife Service

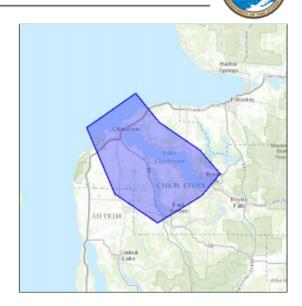
#### **IPaC Trust Resources Report**

LOCATION

Antrim and Charlevoix counties, Michigan

IPAC LINK

https://ecos.fws.gov/ipac/project/ HTTQQ-VWT7F-F25IL-V3YWB-KIZLCM



#### U.S. Fish & Wildlife Service Contact Information

Trust resources in this location are managed by:

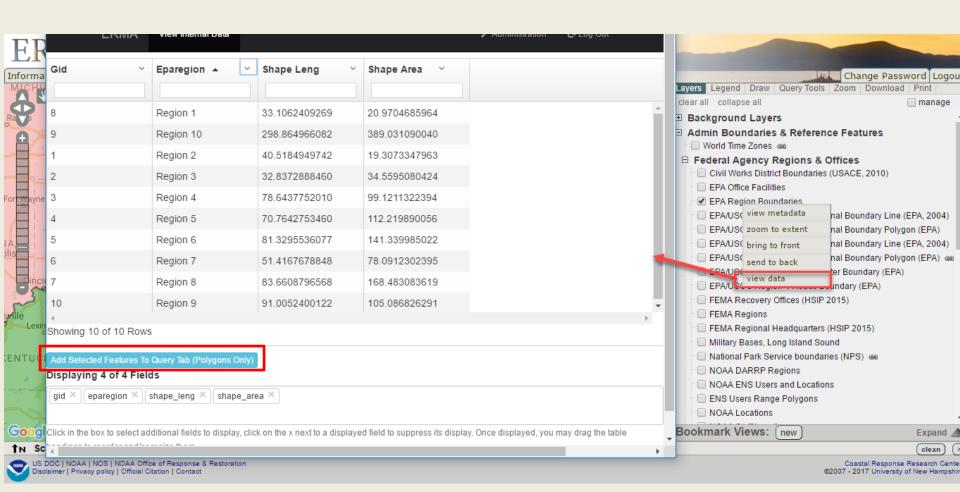
#### East Lansing Ecological Services Field Office

2651 Coolidge Road Suite 101 East Lansing, MI 48823-6360 (517) 351-2555

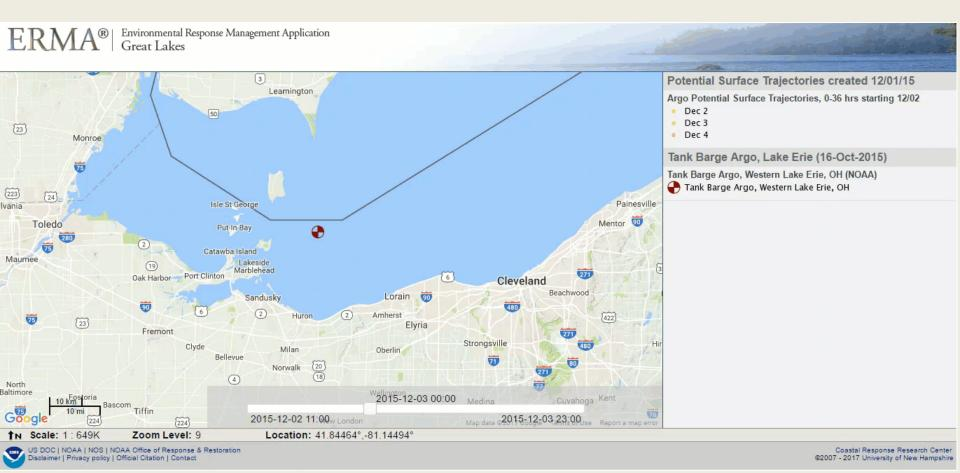
#### **New ERMA Tools - Select Records**

lowing 1 to 100	howing 1 to 100 of 543 records				Show 100 ▼ entries				Search all columns:		
→ 16/19 Columns Shown Enable advanced filters Add to Map								First Previous	1 2 3 4	5 Next Las	
epafacilit 🗍	facilityid 🌲	name 🍦	street	street2 🏺	city 🛊	state 🏺	zip 🏺	url	facphone	emergpocph 🖣	emergpocpi 🏺
Search epafacilit	Search facility	Search name	Search street	Search str	Search city	Search	Search	Search url	Search facph	Search emergpi	Search emergr
100000211914	1000015256	Ultra Dairy, LLC	6750 West Benedict Road		East Syracuse	NY	13057		0	3154348807	110
100000119999	1000020237	Aguadilla Nueva Filtration Plant	Carr. 459, Km 0.3		Aguadilla	PR	603	acueductospr.com	7878913796	7874064727	
100000119999	1000020237	Aguadilla Nueva Filtration Plant	Carr. 459, Km 0.3		Aguadilla	PR	603	acueductospr.com	7878913796	7874064727	
100000208027	1000021399	Slack Chemical Co., Inc	21 Grande Blvd.		Saratoga Springs	NY	12866	www.slackchem.com	8004790439	5184234316	
100000179228	1000022342	Upstate Niagara Cooperative, Inc.	1730 Dale Road		Buffalo	NY	14225	www.upstatefarms.com	7168922121	7168923156	
100000135524	1000022659	Diversified CPC International, Inc.	189 Houses Corner Rd		Sparta	NJ	7871		0	9733837869	
100000135524	1000022659	Diversified CPC International, Inc.	189 Houses Corner Rd		Sparta	NJ	7871		0	9733837869	
100000135524	1000022659	Diversified CPC International, Inc.	189 Houses Corner Rd		Sparta	NJ	7871		0	9733837869	
100000135524	1000022659	Diversified CPC International, Inc.	189 Houses Corner Rd		Sparta	NJ	7871		0	9733837869	

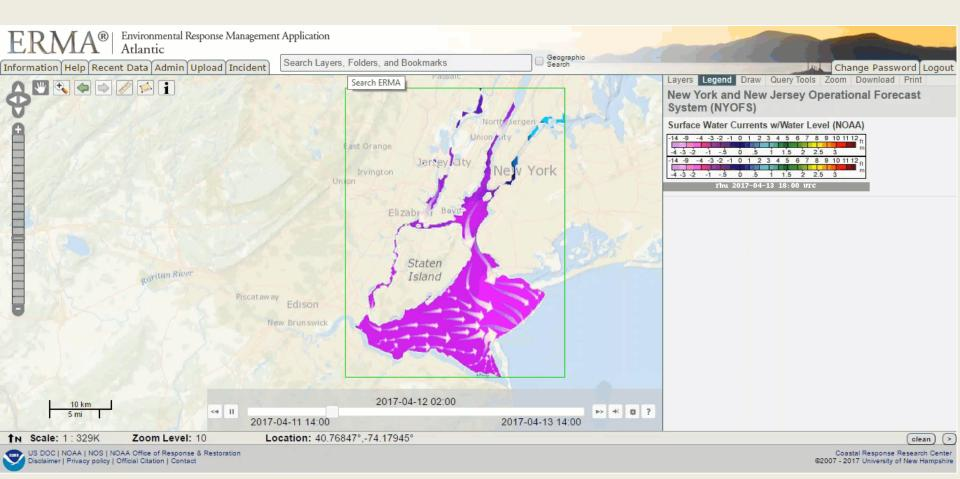
#### **View Data Table**



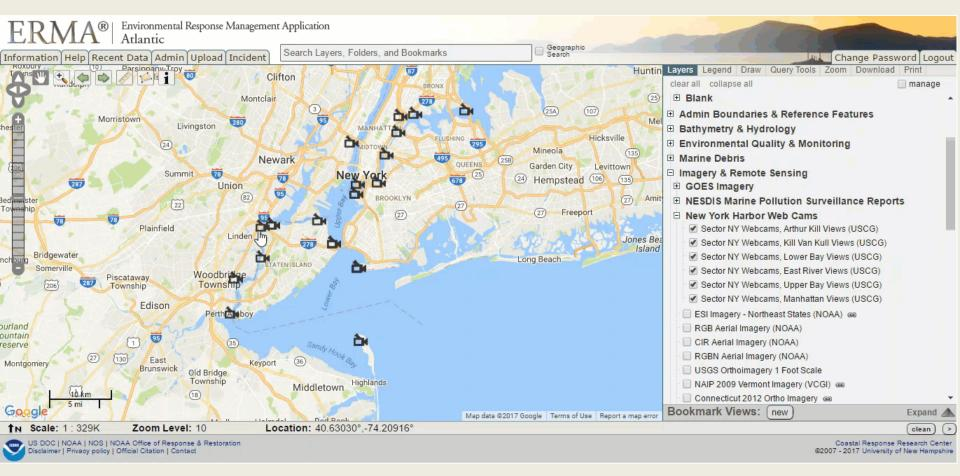
## New ERMA Tools: Time Slider (Internal Data)



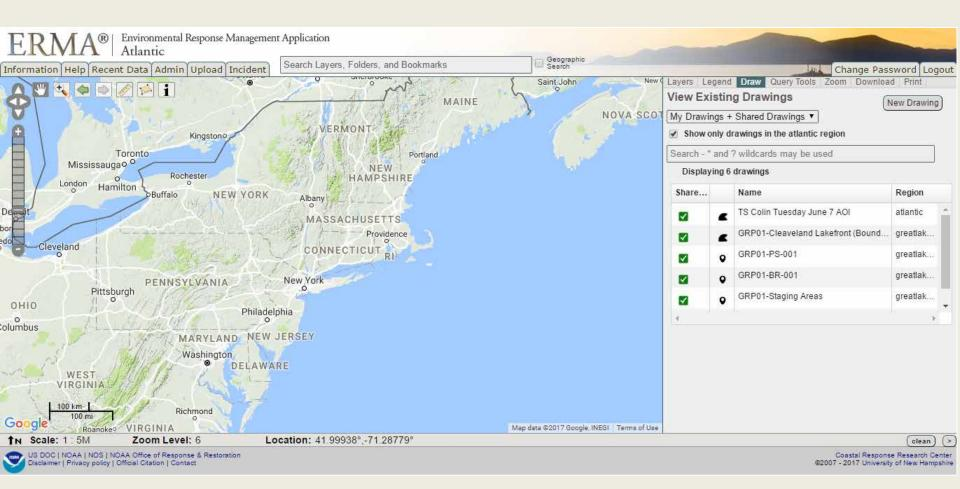
#### New ERMA Tools - Time Slider (External Data)



#### **New ERMA Tools - Webcams**



#### **New ERMA Tools - Draw**



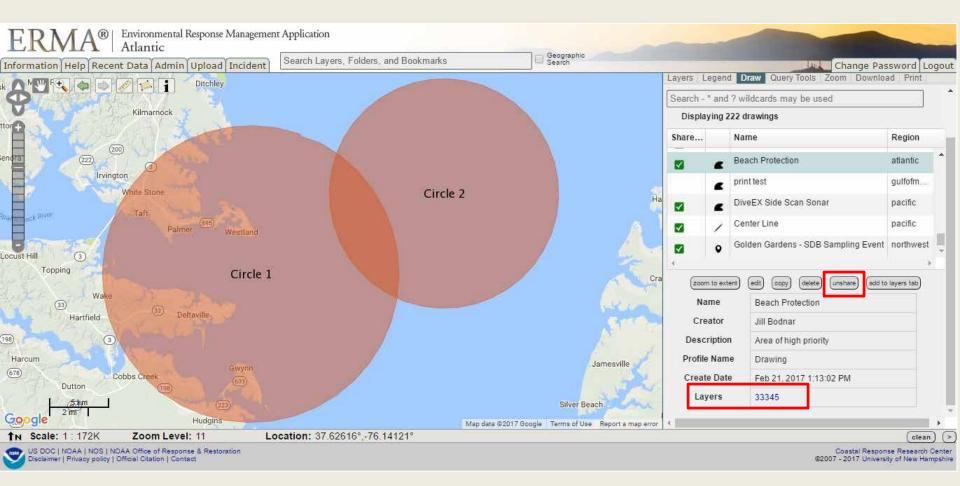
#### NOAA National Ocean Se Step 1: Name & Describe your drawing

## **GRP Drawings**



#### nse and Restoration

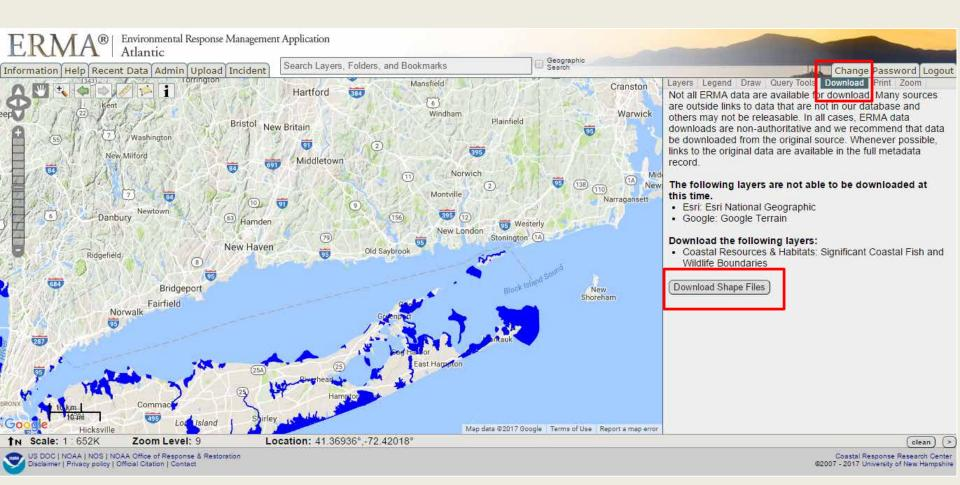
#### **New ERMA Tools - Draw**



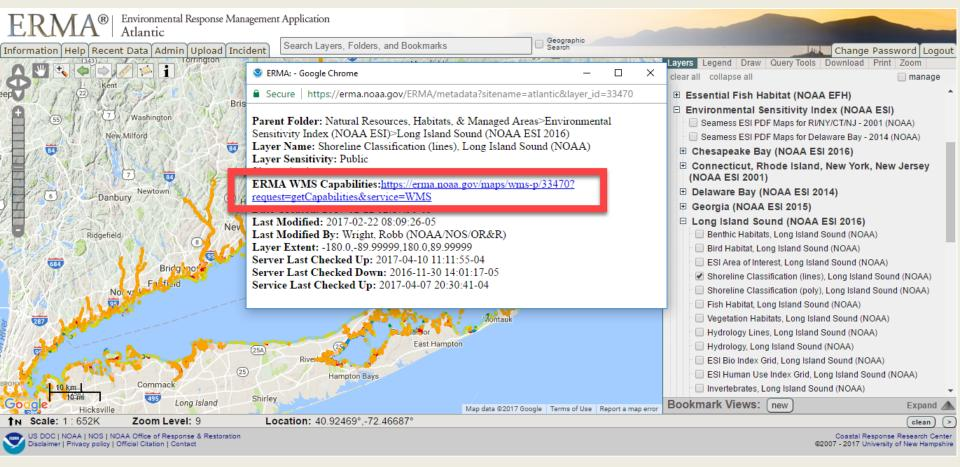
## Interoperability and Data Sharing

- Data sharing plans
- Data download
- Attachments
- Map services
- Redirect to authoritative source
- Secure map services
- Third party applications
  - API
  - DIVER

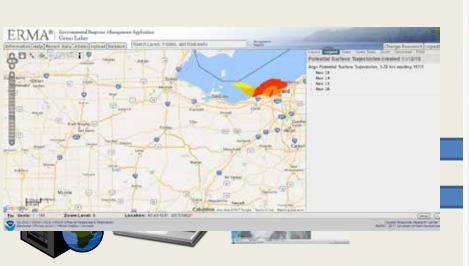
## Data Download (If allowed)

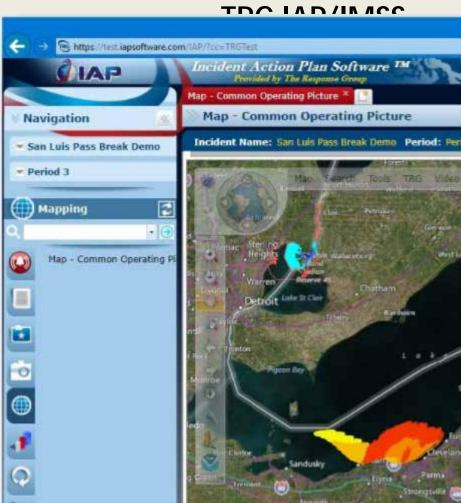


## Map Services (Unrestricted)



## **ERMA COP Interoperability & Standards**





**NEW Feature:** 

Secure Electronic Data Sharing

Shell, ArcGIS Online



**Secure Data** 

**Sharing** 

Click on a row to review or modify a token, or the fff to remove a token.

Created By Robb Wright

Date Created Jun 17, 2016 8:45:32 AM

Modified By Jay Coady

Last Modified Jan 20, 2017 11:41:42 AM



#### Edit Token Details Token ID

cc61049f0cbb49e598b561ddfd08b302

In order to use a token, if must be added to all requests for service data, using the token-"key Tokens are only recognized when the request originates from one of the authorized IP addresses associated with the token.

Token test for TRG to test responder and archive layers. Including TRG's system IP: 50:201.199.122 TRG's proxy IP: 50.201 199 169 and Robb's telework IP: 108.48.101.248

Notes are required to identify the responsible party for using the token, as well as any details regarding the justification for granting the token (minimum length is 5 characters.)

#### **Expiration Date**

2018-01-05



This token will no longer be recognized after the expiration date. All tokens must expire within 1 year.

#### **Authorized Layers**

Layer	Layer Name	
14432	Argo Potential Surface Trajectories, 0-72 hrs starting 11/13	0 8
4		

Tokens may be granted access to specific layers, in which case no other privileges need to be assigned to access those

#### Token Privileges

Event	Sensitivity	Site	
Chevron Refinery Drill 2017.	Responders	southwest	0
9			

Tokens must have permissions assigned to them in order to access non-public layers without an explicit grant (Authorized Layers.) Tokens automatically inherit all the default privileges of the public user.

#### Token Visibilities

Visibility	Site	
12		7.4

in order for a token to access a layer with an assigned visibility, the token must be granted that right, or the layer must be assigned to the token explicitly (Authorized Layers ).

#### Allowed Hosts (by IP)

IP Address	
50.201.199.122	
108.48.101.248	<b>6</b>
50.201.199.169	
4	100

+ Update Token

Tokens may be created without IP addresses, but such tokens will not be usable until one or more IP address is added





# Manage Third Party Applications Displaying 4 Applications Access Token DWH Layer Mover DIVER update\_ATD15\_UAS ERMA Scrubber

Click on a row to review details for an application or the fift to de-authorize an application.

# Third Party Applications

#### New Application Details Application Name

Enter the application name,

The application name is the name presented when ERMA asks the user to authorized the application.

#### Application ID

ERMA will generate the Application ID upon save.

Applications must provide their Application Identifier with each request they make

#### Application Signing Key

ERMA will generate the Application key upon save.

Applications must sign all requests they make using their application key. The Application Key should be treated as a sensitive piece of data, and not exchanged/provided via any means of communication that may be visible to third parties (such as via email, or chat clients).


#### Notes

Please describe the reason for the application, and provide pertinent contact information for the application using the token, etc.. This field is required.

Notes are required to identify the responsible party for the application, as well as any details regarding the justification for granting the application access to ERMA (minimum length is 5 characters.)

#### **Expiration Date**

2018-04-11



Application tokens may be valid for up to 1 year, after which access will automatically be disabled. Updating the expiration date will extend the life of the application keys.

#### Allowed Hosts (by IP)



Setting the IP addresses increases application security by preventing the application keys from being usable outside of recognized addresses. Applications may be created without IP addresses, but the practice of doing so is discouraged, as it may diminish the security of the application.



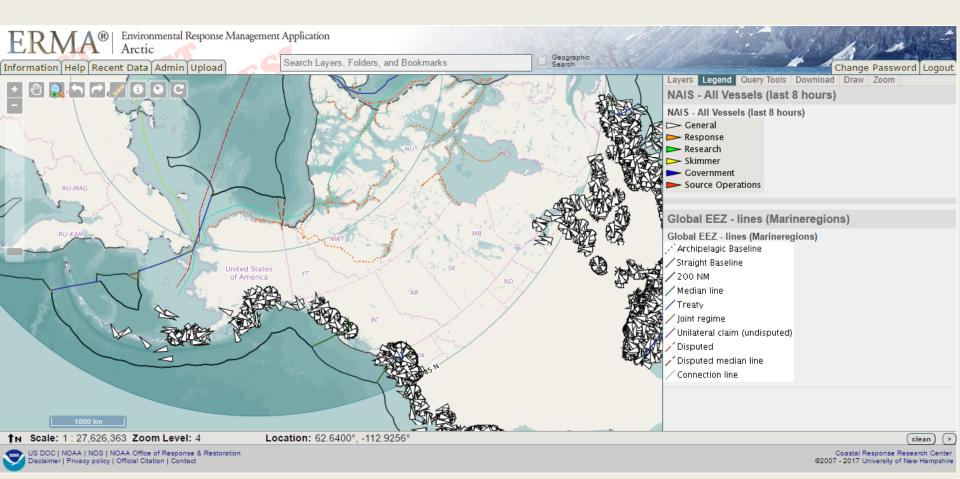
And at Last.....

Where are we heading?

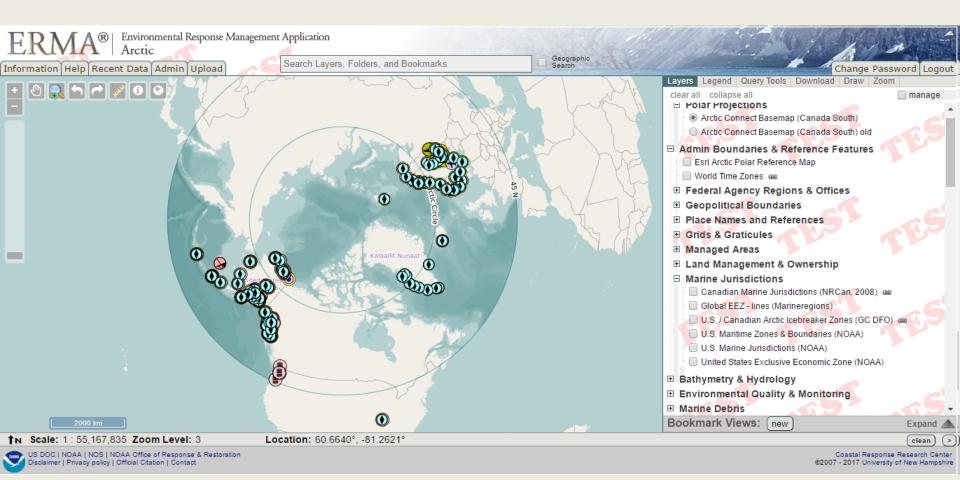
## **Software Updates & Polar**



## **Polar Projections & Data**



#### Polar vs. Mercator



## **Acknowledgments**

- NOAA:
  - Amy Merten
  - Michele Jacobi
  - George Graettinger
  - Ben Shorr
  - Robb Wright
- Genwest Systems, Inc.:
  - Jill Bodnar
  - Michael Greer
  - JB Huyett
  - Zach Winters-Staszak
  - Rachel Fox

- I.M. Systems Group/Freestone:
  - Jay Coady
  - Nicolas Eckhardt
  - Matt Dorsey
- Development Team:
  - Aaron Racicot, Z-Pulley
  - Chander Ganesan, OTG
  - Robert St. Lawrence, UNH
  - Martin Ledoux, UNH

<u>Funding Sources:</u> Coastal Response Research Center, **US EPA**Region II, Bureau of Safety and Environmental
Enforcement, U.S. Coast Guard, NOAA's Office of Response
and Restoration and Coastal Storms Program, Oil Spill
Recovery Institute,

## Please Visit Our ERMA Regional Sites Response.restoration.noaa.gov/ERMA

